

ADUCTION OF MATERIAL de of the individual contributer e publisher or board of directors. Publishing straggers, unless l'supplited for publication in the

0 00

IN THIS PUBLICATION ARE

Q.

POST OFFICE BOX 514-BUFFALO, NY14205-0514-U.S.A.

WORLDWIDE

TV-FM DX ASSOCIATION

MISSION PROVIDING L FROM THE WE-LIFE DICEST WITHOUT PERMISSION OF D. INDIVIDUALS AND OTHER ORCHAIZATIONS ARE GRANTED SUCH OVER CREDIT IS GIVEN TO THE STURCE.

and an rst

ANNUAL DUES: \$24/year: U.S. addresses

U.S. funds) (payable in \$26/year\* to Canada \$36/year\* for airmail service to all other \$38/year\* (\*Payable in U.S. funds)

11/96 BILL NOLLMAN 35 NYE RD GLASTONBURY C  $\Box$ 06033



### WORLDWIDE TV-FM DX ASSOCIATION SERVING THE VHF-UHF DX ENTHUSIAST

THE VHF-UHF DIGEST IS THE OFFICIAL PUBLICATION OF THE WORLDWIDE TV-FM DX ASSOCIATION, DEDICATED TO THE OBSERVATION AND STUDY OF THE PROPAGATION OF LONG DISTANCE TELEVISION AND FM BROADCAST SIGNALS AT VHF AND UHF. W.T.F.D.A. IS GOVERNED BY A BOARD OF DIRECTORS: TOM BRYANT, GREG CONIGLIO, BRUCE HALL, DAVE JANOWIAK, AND BILL THOMPSON.

EDITOR/PUBLISHER : BILL THOMPSON COMPTROLLER: DAVE JANOWIAK FM NEWS: GREG CONIGLIO CONVENTION CO-ORDINATOR: TOM BRYANT TV NEWS: DOUG SMITH PSB: BILL HEPBURN SATELLITES: GEORGE JENSEN CONTRIBUTING EDITORS: TOM BRYANT, DANNY BUNTIN, GREG CONIGLIO, VICTOR FRANK, BILL HEPBURN, GEORGE W. JENSEN, JEFF KRUSZKA, TIM MCVEY, FRED NORDQUIST, MATT SITTEL, DOUG SMITH, STEPHEN WEST, THOMAS J. YINGLING, JR. LAYOUT : BILL THOMPSON. COVER DESIGN BY: HARRY HAYES.

### FROM THE STAFF:

<u>VOTE</u>: The centerfold of this month's VUD contains information about the two bids to host our 1996 convention, and a ballot for you to make your selection. Both proposals are well thought out and each has plenty to offer our conventioneers. BALLOTS MUST BE POSTMARKED NO LATER THAN 1/10/96. The outcome will be announced in the February VUD.

**E-SKIP\_COMEBACK?:** Although the openings don't tend to be as intense as they are in the summer months, Es usually makes a brief appearance in late December and/or early January. The winter openings often feature unusual paths and have been known to account for some rare loggings. We mention this to update newcomers who might not be aware that Es even exists during the winter months...and to remind veteran dxers to check the low VHF channels (particularly 2) for activity. It's easy to get out of the habit of looking for Es after the summer openings have fizzled out. And YES, it can make it into the FM band too!

**NEXT MONTH IN VUD:** Greg Coniglio will highlight the 1995 FM Es season, and Doug Smith will do a similar report on '95 TV Es. What were the best days? Were any record distances logged? Statistics, graphs and charts will accompany these reviews of what was an excellent season for many WTFDAers.

**MORE GOODIES:** As you've probably noticed, Jim Thomas has added to his line of WTFDA-oriented products. There's a handsome reflectorized license plate; and in response to popular demand...a new T-shirt design is available. Although the club does not officially endorse ANY products or services offered by our members, we appreciate the effort and interest.

**SEASONS** (REFOINCS: Everyone on the MOFIA Board of Directors would like to extend warmest greetings for a joyous holiday season along with best wishes for the approaching New Hear. Our thanks to all who have participated in club activities during 1995. No matter how large or small your part, (just being a member is important) every contribution has been appreciated.

# **1996 CONVENTION INFO:**

An introductory note from your convention coordinator: John Broomali and Jim Thomas have tendered bids for our 1996 convention, and both offer excellent choices. As you make your decision, i hope you will carefully consider both entries and cast your vote for the one that best suits your interests. <u>THE BALLOT IS ON THE BACK OF THIS PAGE</u>

### NORTH GEORGIA: (quoting from John Bromall's proposal)

The 1996 WTFDA convention is scheduled for August 9-11 at the Fort Mountain State Park, eighty miles from the Summer Olympics in Atlanta. My strongest credential as convention host is that I have done It before; at the Cohutta Lodge on Fort Mountain In 1988. If the DXers who attended in 1988 enjoyed that convention, I know they will appreciate this return invitation. I have some alternative convention DX sites including Sweat Mountain, the highest privately owned land in Metro Atlanta. Special tours in 1988 included touring the CNN Center, visiting the FCC Regional Office, and various radio and TV stations. Additional ideas for 1996 include satellite uplink sites, meeting broadcasters from around the world who are covering the Olympics and seeing HDTV (high definition television) in use. There are WTFDA members in the area who could assist me with the work and planning. I want the 1996 WTFDA convention to be as good as the Olympics, and talked about favorably for many years to come.

### ESTES PARK, COLORADO: (paraphrasing from Jim Thomas' proposal)

The 1996 WTFDA convention will be held August 2-4 at Estes Park, CO; and will be co-hosted by Jim Thomas (no previous WTFDA convention experience but has attended numerous hamfests) and Doug Allen (who does have WTFDA convention experience). The site is 50 miles NW of Denver and accommodations would be at "The Dripping Springs B&B Inn and Cabins". Availability of this facility is confirmed, and we would basically have the place to ourselves. The facility can handle 30-40 people (sharing rooms), and the owner will allow antennas as long as they are not attached to their buildings. Plans are also confirmed for two scheduled tours...one to Two Eagle Communications at Ft. Collins (umbrella for 3 FMs and 1 AM); and The National Bureau of Standards (shortwave time service...stations WWV, WWVB, and WWVL). A room suitable for 10-12 occupants and equipped with a tv/vcr for viewing tv dx tapes will be available at the lodging facility. Other recommended activities include a 'dxpedition' in a national forest or national park area and free time to explore, dx, or visit.

# BALLOT

My choice for the 1996 convention is:

NORTH GEORGIA	N	ORTH	GEORGIA				_	_	-	-	-	-	_	
---------------	---	------	---------	--	--	--	---	---	---	---	---	---	---	--


COLORADO -----

Mail completed ballots to:

Tom Bryant WTFDA Election Coordinator 849 Todd Preis Drive Nashville, TN 37221-2607

4

(Ballots must be postmarked no later than January 10, 1996, and must bear your VUD mailing label, or a copy of it, to be valid.)




attach your mailing label here




### EDITED FOR THE 'VHF/UHF DIGEST' BY TOM BRYANT, 849 TODD PREIS DR., NASHVILLE, TENNESSEE, 37221

Ho! Ho! Ho! We must have been very good little DXers this year because Santa has delivered a fine holiday treat for *Time Tunnel* readers...another set of hand-drawn test patterns from WTFDAer Robert J. Williams of Twin Falls, ID.













# WTFDA INTERNET LIST

-Greg Coniglio (coniglio@geog.buffalo.edu)

75313.43@compuserve.com

sbranch@alfalfa.csci.csc.com

David Austin Steve Branch Eric Bueneman Tom Bryant Phil Bytheway Saul Chernos

Mike Cherry John Combs Greg Coniglio Pat Dyer Victor Frank Scott Fybush Peter George George Greene Neil Griffin Mike Hawk Bill Hepburn Mike Jeziorski John Jefferson

Neil Kazaross J.J. Kitsko Howard Krinsky Mike Lazaro John Lentz Fred McCormack Dave Markson Paul Mount

Bill Nollman Fred Nordauist Joe Perge Al Quaglieri Jim Renfrew Andy Reninger Kurt Richardson Steve Ryan **Rick Shaftan** Matt Sittel Doug Smith Bob Smolarek Paul Swearingen Andrew Thomason A.G.Thomason@pmms.cam.ac.uk

EBSDJDX@aol.com 102037.452@compuserve.com bytheway@atk.com schernos@torfree.net icie@web.apc.org mike.cherry@compucom.islandnet.com Ganges, BC YINYANG@delphi.com coniglio@geog.buffalo.edu Patrick.Dver@TLCT.com frank@sneezy.sri.com fvbush@world.std.com pgeorge@sallie.wellesley.edu 74367.3305@compuserve.com GRIFFIN0963@uni.edu mhawk@engrss2.unl.edu hepburnw@aestor.am.doe.ca mj@icbr.ifas.ufl.edu johnj53816@aol.com MPNN49A@prodigy.com neilkaz@interaccess.com JJKITSKO@aol.com hak1@pge.com 70353.266@compuserve.com jlentz@ods.sol.net 71117.1047@compuserve.com Dave@Markson.mv.com prmount@attmail.com SWKX26B@prodigy.com 76062.1455@compuserve.com fnordqui@erc.cat.svr.edu WB8HWF@aol.com 0005682193@mcimail.com jimrenfrew@delphi.com a.reninger@genis.com karichar@mailbox.syr.edu sryan@vnet.ibm.com 70322.1342@compuserve.com 76255.2171@compuserve.com 72777.3143@compuserve.com 76150.3305@compuserve.com plsBCBDXER@aol.com

Fairfax, VA Champaign, IL Ferguson, MO Nashville, TN Seattle, WA Toronto, ON Toronto, ON Orlando, FL Clarence, NY (Buffalo) San Antonio, TX Menlo Park, CA (S.F.) Waltham, MA (Boston) Brockton, MA Akron, OH Cedar Falls, IA Lincoln, NE Brampton, ON St.Augustine, FL Billings, MT

Barrington, IL Latrobe, PA Arroyo Grande, CA Guilderland, NY Muskego, WI St.Paul, MN Merrimack, NH Lincroft, NJ

Glastonbury, CT Clay, NY (Syracuse) Newark, OH Albany, NY Rochester, NY W.Palm Beach, FL Syracuse, NY Don Mills, ON Sparta, NJ Asheville, NC Pleasant View, TN High Bridge, NJ Topeka, KS Cambridge, UK

\* Addresses are listed from an Internet perspective. Exact procedure on your system may require a different standard-contact your system administrator if you aren't sure. (For example, within Compuserve, their addresses are just 76255,2171 i.e. the period replaced with a comma, and no compuserve.com required)

# **RADIO/TV INTERNET RESOURCES**

Greg Coniglio (coniglio@geog.buffalo.edu) (Thanks to Doug Smith, for assistance with this project, including writing the sections on Compuserve, FTP, FCC, and Industry

Canada!)



### COMPUSERVE

There are two "forums" on Compuserve of particular interest to the DXer: HAMNET: The basic purpose of this forum is ham radio. But section 21 is exclusively devoted to Broadcast DX. It's about evenly split between AM and TV, with occasional FM items. I try to post each week's FCC broadcast actions and applications to DL 21 the following Sunday night. WTFDxA members into VHF/UHF utility DX should also check out section 2, VHF/UHF Scanning. Occasional stray messages also end up in S16 ("DXing", it refers to international DX on the shortwaye ham bands, but occasionally shortwaye and broadcast DX items end up here) and S20. ("exotic/weak signals", intended for hams who chase distant stations on the VHF/UHF ham bands. Again, occasional stray broadcast-related messages land here. Actually, the intended messages in this section could also be of interest to the WTFDxA member. Unfortunately, there isn't much activity in S20.)

BPFORUM: This forum is intended for employees of broadcast stations. However, a job in the industry is not a prerequisite for entry. (indeed, one section, S23, is specifically set aside for visiting non-broadcasters) Things are spread out quite a bit on this forum - the DXer should browse sections ("The Lobby"), 2 (TV), 4 (engineering), 9 (FCC), 10 (radio), and 22 (hot topics). Discussions of distant reception are rare here. But many stations mention call or format changes in sections 2 and 10. And there are frequent discussions of industry trends.

# E-MAIL "D.O.W.N." (DX ON-LINE WEEKLY NEWS)

This is an excellent e-mail bulletin run by WTFDA'er Kurt Richardson. People send their recent DX catches to Kurt in a report format not unlike what is seen in VUD columns. Kurt compiles the reports into a sort of "electronic bulletin" which he attempts to get out every Saturday during the season, and on an as-needed basis the rest of the year. A great way to find out about that big opening sooner

# than ever before! E-MAIL DX TIP ALERTS

Several DXers have a "mailing list" of DXers who are interested in getting DX tips via e-mail. I have two lists myself, one for tropo, and one for e-skip. I try to e-mail alerts as soon as I become aware of an opening when I can! Saul Chernos has a major e-mail list (his e-mail can be found in the WTFDA Internet List), and I do as well, so e-mail me if you are interested. FTP (FILE TRANSFER PROTOCOL)

"FTP" is a program that allows the user to dowload files from a remote computer. Most major Internet providers allow this now, as far as I know. There are a few major sites of interest to the user, that are "anonymous". This means anyone can use the system just by typing in "anonymous" when the login prompt appears. Note that Web Browsers can also display ftp sites in a Web format, just include the http:// prefix before the ftp site. INDUSTRY CANADA:

Point your FTP client to "info.ic.gc.ca". (using the WWW through Yahoo-see World Wide Web, look under Government, Countries, Canada.) I'm afraid I forget the exact directory but want to say it's /ic-data/regulatory/gazette/1995. The directory contains a number of files named by the date of posting - "10-01-95.E", "09-23-95.F", etc... The letter indicates the language of the file, with the .E files in English and the .F files in French. Files with no letter include both languages. You can "subscribe" to these updates. This works even if you don't have FTP access; all you need is the ability to receive email. Send a message to "listproc@info.ic.gc.ca". The subject of the message is ignored. For the first line of the message, type "subscribe gazette-list Doug Smith". Of course, replace "Doug Smith". Smith" with "your" name! Each new file will be automatically emailed to you as it's posted on the FTP server. These files contain Canadian Radio-Television Commission decisions and applications. In Canada, two government entities are involved in broadcast regulation. The CRTC decides whether a given application is in the public interest. Then, if the CRTC decides (for example) that there should be a new English-language TV station in Ottawa, the Department of Communi-cations finds a channel on which that station can operate, and decides how much power it can use and where it can locate its transmitter without interfering with other stations. I haven't been able ...to find DOC information online. The regulatory situation in Canada means that you'll be able to learn when new stations are granted and (usually) what channels/frequencies and (sometimes) how much power are assigned. You won't be able to determine the tower coordinates, antenna height, channel offset, or other related technical details.

### FCC FTP SERVER:

The FCC operates a FTP server. Connect to "ftp.fcc.gov". There's also a Web server - I want to say it's "www.fcc.gov" but could be wrong. It's easily accessable through Yahoo. The FTP server contains broadcast policy decisions, but routine technical decisions are "not" posted. (see "FCC**7** WORLD" below.) The FTP server does, however, contain the FCC Engineering Database, the basis

U.T.F.D.R. INTERNET RESOURCES – DECEMBER 1995, of all printed DXer references! (NRC Log, FM Atlas, NA TV Database) Look under "/pub/Bureaus/ Mass. Media/Databases". The AM, FM, and TV databases are here, along with the FM and TV directional antenna databases (the AM directional antenna information is part of the general database) and "dictionary" files explaining the structure of the databases. If you download one of the databases, do be sure to get the appropriate dictionary file, or you'll be totally lost! A Windows viewer for the AM database exists on Compuserve's HAMNET, but I'm not aware of any viewers for the FM or TV data. Right now, you're on your own. (I am using the TV database for my column and the next edition of the printed DB, but data extraction was a complicated process recommendation of the recommendation of the prime of the order of the explain of the programming experience, look here: it's a real gold mine for the DXer! FEDERAL COMMUNICATIONS COMMISSION FCC FAX SERVER: The FCC also operates an automated fax server. Unfortunately I forget the

phone number — (202) 418-something, doesn't do a whole lot of good... But the number is available on their WWW site. Routine technical decisions and applications are available from this server The menus don't tell you, but you can retrieve a maximum of five documents per call. If you tell the server you "aren't" calling from a fax machine, it'll ask you for a phone number, and the fax call will be on the U.S. Government.

### FCC WORLD BB5

A communications law firm in Washington operates a BBS that posts FCC technical decisions and applications Call (202) 887-5718. Look for "APPS1010.95" (applications) and "ACTS1010.95" (actions). The number after APPS/ACTS is the date of the FCC release; there'll be five files of each type every week. (usually. Some weeks, some of the files will be missing. This seems to coincide with major conventions when many of the Commissioners are out of town, or with holidays when people are on vacation) FCC World uses a document scanner to scan printed documents into text files Unfortunately, character recognition isn't a mature technology yet, so there will be lots of errors in these files. Luckily, OCR usually gets numbers right, so if you see a power or set of tower coordinates, they're probably right. But you should expect a lot of gibberish in the FCC World files FCC FTP SERVER: (see FTP)

### USENET NEWSGROUPS

These are the "discussion forums" of the general internet. Participants send "posts", which are kept for people to read, and reply to. They can also be done in the form of a "listsever", in which case the subscriber gets each "post" received as an e-mail. (WARNING: This can be expensive if you are paying for your service, as many newsgroups have numerous postings!) There are literally tens of thousands of groups, but the ones most relevant here are: (There are probably more radio related newsgroups out there. Let me know if you find any of interest!)

### rec.radio.broadcasting

Topic is radio broadcasting in general, moderated by William Pfeiffer of Airwaves Radio Journal This is a very interesting newsgroup to the radio fan and DXer. Common topics include format changes, DJ and other radio talent updates, old-time radio, discussions on current controversial radio-related issues (Stern, LMAs, Docket 80-90, etc.), and the general state of radio. Many format changes can be found here first! DXing also occasionally comes up, often in the form of someone inquiring why stations 1200 miles distant were suddenly coming in at local strength!

### rec.radio.noncomm

nilar to r.r.b., but somewhat more focused on issues concerning non-commerical radio. WORLD WIDE WEB

### http://www.yahoo.com

More than just radio related, this is a good place to start if you want to search for any topic of interest on the internet, but don't know exactly where to look. There are broad categories, recreation, politics, entertainment, etc., with many sub-categories. "Yahoo" is a very thorough representation of what is on the WWW. (It must be difficult to keep up to date; I recently heard that the number of WWW pages doubles every 56 DAYS, but they do a good job. The number of Web Pages is approaching seven million, according to another source). Most radio/TV related items can be found under the Entertainment/Radio and Entertainment/Television folders. I have listed others, and interesting highlights from that folder below. (Keep in mind there are more interesting items in these directories, but too much to list here). http://www.yahoo.com/Entertainment/Television/Stations

http://www.yahoo.com/Entertainment/Television/Networks

These two sites within Yahoo desecribe respectively, a listing of TV stations on the Internet, and a list of television networks with Web pages on the Internet. These can be of interest to DXers, because they may have program listings techincal information, coverage maps on a few of them, not to mention the ability on most to e-mail the station, should you need any information. It can be interesting to the general TV fan, because most of the pages have station logos, pictures of the newsteam, etc.

### http://www.yahoo.com/Entertainment/Television/Amateur\_Television

A guide to Internet resources on ham TVI

http://www.yahoo.com/Entertainment/Radio/Internet

A guide to radio material that is available on-line over the Internet. http://www.mit.edu:8001/activities/wmbr/otherstations.html

There are several listings of radio station web pages available on the Internet. This one appears to be the most comprehensive. It is run by WMBR, 88.1 in Cambridge, Mass. As of September 18, there were listings for 623 U.S. stations, 75 Canadian stations, 19 Australian, 80 European, 12 Q Other", and 60 radio networks. This list is growing rapidly!

# W.T.F.D.R. INTERNET RESOURCES - DECEMBER 1995

### http://www.rain.org/~gary1580/radiost.htm

Another fine list of radio stations on the Internet with Web Pages. http://radio.aiss.uiuc.edu/~airwayes

This is a radio related web page run by William Pfeiffer of Airwaves Journal, the same person who runs the rec.radio.broadcasting newsgroup. Lots of interesting stuff here, and lots of links to other interesting radio related sites! Within this site is a sub menu accessible by http://radio.aiss.uiuc.edu/ ~rrb/fccdb.html. It is an interactive query of the FCC's AM database, by call letter, frequency, region, etc. which returns information searched right out of the FCC's files. There is even an option to display on a local map the location of the transmitter of the station you chose! I hear a similar FM function is in the works, so stay tuned!

### http://www.lincnet.com/fmcall.html

This is another site for querying the FCC's official database. This one WILL do FM stations in addition to AM for anything in the U.S., and stations close to the U.S. border in Mexico & Canada. Similar to above, stations can be queried in a variety of ways, and the requested station's transmitter location can be displayed on a detailed map built from the U.S. Census Bureau's "TIGER" street network database. TIGER is a very detailed street map constructed by the U.S. Government. (find more about this at the U.S. Census Department's homepage, at http://tiger.census.gov. This may also help in tracking down that street address you heard on an unID station!) TIGER is a very detailed representation of the U.S. street network, supposedly every road. Since the U.S. Government cannot copyright or sell public information such as this, many companies have taken this data and repackaged it in a nicer format and sold large map packages. "Street Atlas USA" is probably the best example. But you can use it here free, albeit without all the "bells and whistles."

### http://www.nab.org/

The WWW page for the National Association of Broadcasters.

### http://www.magi.com/~moted/dr

The official DAB homepage. This is Canadian in origin but has news on DAB developments from all over the world.

## WEATHER ON THE INTERNET



Weather can be very important to the DXer as well! There are a huge number of weather related resources now available on the Internet. Probably the best location I have come across so far is a site run by the University of Michigan: http://cirrus.sprl.umich.edu/wxnet This also has a link to almost every other weather home page of significance, including weather pages of many U.S. and Canadian TV stations! Myself, I have also found reliable the older "Univ. of Illinois Weather Gopher", beacuse it is simpler, and faster. Access that at gopher://wx.atmos.uiuc.edu There is also a link to this site found in the Michigan list.

There are many radio and TV stations, as well as related companies and networks, with home Web pages on the Internet now. At one point I was considering listing them for the VUD, but now the list is much too lengthy! Most of them probably can be found in the sources above, somewhere in Yahoo, or using the "search" function that Yahoo provides, for something specific you are looking for. There are also many weather related WWW pages on the Internet that I reccomend, for getting the latest forecast, and maybe getting a head-start on that big trop! I am hoping to make this feature "interactive" as well, hi, so if you find any other resources on the Internet not listed that you would like to share with us, let me know via e-mail or regular postal mail! Also, let me know if you have an e-mail account, so I can add your name to the WTFDA Internet e-mail list! Looking forward to hearing from you!



get one hook-up absolutely free!"

# WTFDA Mailbox December 1995 Asheville. NC 28806 76255.2171@Compuserve.com

Matthew C. Sittel 110 Bear Creek Lane, Apt. A-4

Thanks to everyone who has taken time to fill out the WTFDA membership survey! I'll publish the results in next month's Mailbox column. As of November 8, 1995 I've already received 109 surveys. Along with our board members, I am very pleased with the response. Your input is most appreciated!

Those who remember the Mailbox column from years past will recall that reminders as to membership renewals were published every month. With the help of Bill Thompson that information will be returning to the pages of the VUD very soon! A membership list is being planned also. Details on that in upcoming months!

### \* Fernando Garcia, Apartado 30, Suc. B, Cd. Guadalupe, NL 67181 Mexico

This is an introduction. I'm 33, married for 5 years (no children for now, only a dog and a cat). I work on the sales department of a nationwide company. I have contact everyday with people in 20 major cities of the country (sometimes, I ask them about their new TV stations in their cities). I've been a DXer since 1976 when I was a SW enthusiast (getting QSL's worldwide). I've also been decidated to MW, FM, and CB operator.

I have lived in three different parts of the country.

Navojoa (southern part of state of Sonora in the northwest of the country): This is my hometown, since I was a child and able to operate a TV set I was always astonished because sometimes there were some strong signals from USA TV stations. I thought to myself that these stations sure run a lot of power and must be in the border cities of the USA. Some years later I decided to get IDs from these Es signals and to my surprise was able to get KRNV-4 NV and KTWO-2 WY. These stations were not near the border. This place was a DX heaven, only 2 TV stations. local ch 8 and a semi-local on ch.2, and no FM stations. Lots of Es catches and some tropo along and across the Gulf of Baja California, the longest tropo only at 300 miles. I was DXing TV and FM from this location for only 2 vears.

Guadalajara (capital city of state of Jalisco): I lived there for 10 years. The major event was an Es opening to Central America with strong signals for more than 5 hours. Tropo was nearly nothing because of the mountainous area.

Monterrey metropolitan area: I've been living here since January 1991. At this location the big surprise (against the other 2 cities) was the super tropo openings. I have logged 1,000+ mile tropo during every month of the year, except for August (only 750 miles). May 1995 was by far my best tropo month ever with 6 days in a row with 1,100+ mile DX and 29 days of 600+ miles DX. Those big catches are thanks to my location: 1800 ft. ASL on foothill of Saddle Mountain (5900 ft.). Gulf waters are 200 miles away. Most of my longest catches (Florida UHFs) are over 90% water path, over the Gulf of Mexico where the cold fronts mix with the hot waters. The Gulf is a place legendary for its high pressure areas mainly in early spring. There is no serious problem of blocking UHF channels from Mexican TV stations because of the high mountain to my southwest and that this band is not much in use yet.

\* Walt Breville, 1149 Innsbrook Estates, Wright City, MO 63390

10

I've been meaning to write this letter as one thing I want to write about required more space than was available on the Membership Survey.

I wish the TV DX columns would be like the FM DX columns, that is, have each reporter include the city or town with his/her call letters & channel number, and have the layout like the FM columns...or at least have each reporter list the city or town with each catch. When the catch is from a WTFDA Mailbox, December 1995

large state it is hard to visualize where it is from, unless the reader has a very good memory for call letters & corresponding cities, I sure don't and likely many other members are like me.

If space is at too much of a premium to do this, then do it this way: have the reporter list channel number and city/town & state, but NOT the call letters. Call letters change so much more often in recent years that I have given up on them as irrelevant! Also if space is at a premium I think it would be plainer if each person's report was in a continuous stream of sentences of cities & channel numbers (NO call letters) without being in an organized column...even that would be easier to read and decipher than the present silly system of each reporter listing call letters, channel numbers & distances in two separate little columns. I'd even be willing to pay a couple bucks extra dues to make this possible and also make the print a wee bit larger. 73 Walt.

### \* Bill Nienajadly, PO Box 2999, Clifton, NJ 07015

Hi everyone! I've been a WTFDA member since 1988. My age is 36 years. I've been DXing FM on and off since 1975. My other hobbies include ham radio, my call is KF2OK and I am extra class. I would suggest to all who don't have a ham license to go out and get the no-code license, it's real easy.

It took me a year and a half to go from no code to extra class (20 WPM Morse code), I did it just to see if I could do it. I rarely use Morse code any more though.

I used to be editor of Eastern TV-DX and I was one of the promoters/researchers of the FM ceramic narrowband FM filters that turned average FM tuners and receivers into HOT DX performers which can easily tune adjacent channels next to strong local stations. In fact I wrote several articles on FM ceramic filters a few years back.

I live 12 miles from New York City and the only way to DX FM here is with a narrow band selectivity tuner. I can DX any adjacent channel and regularly get as far out as Boston 89.7-102.5, also Baltimore 105.7 to Endicott 105.7 on a daily basis, from 150-180 miles.

My all-time catches include CBCT 96.1 at 663 miles and WSHW 99.7 at 651 miles on trop. This year is excellent for tropo. Shortest FM skip WXVU Cincinnati, OH and shortest TV skip channel 3 from Wilmington, NC. Longest FM skip San Antonio, TX.

A couple of suggestions, how about a ham net for the WTFDA on 40 meters on the weekends? Meet on 7.255 E-CARS net?

How about someone in the WTFDA who could develop a fine tuning circuit for digital tuners? This way you could 'off tune' for better DX? Or how about a variable continuous tuning narrowband FM selectivity circuit? You would be able to go from 75 kHz to 230 kHz continuously instead of just hitting a fixed selectivity switch?

How about a mast mounted trap with remote at the DX shack, you could either use it for FM or TV. It would trap any channel you wanted at variable attenuation!

I want to thank everyone who has made the WTFDA a success. Let us all thank those editors, publishers (and reporters) who have volunteered their time (and sometimes expenses) into the WTFDA.

Perhaps we should do more promotion of the WTFDA. Let's show others what TV and FM DXing is all about. Let's turn on others to FM narrowband filters and show how much easier it is to DX FM. GooDXing Bill.

Happy holidays to all WTFDA members! 73s Matt.

Next month: Results of the WTFDA membership survey.

page 2



Jeff Kruszka, Editor 5024 S. Braxton Baton Rouge, LA 70817

December 1995

Well, as you can see, I've moved, so take note. I finally bought my first house, and it was quite a busy month last month. I haven't got my antenna up yet, but still managed to get some good DX at the end of October (including 1 photo). Send in those summer E-skip photos!

Some more photos from Robert Delaney (KA9UVY), Mt. Vernon, IL:

### Equipment:

1990 Zenith 13" color ss 1311W, GE VCR. UHF: CM 7' #4251 up 110' w/RDX labs UA-900 preamp and RG-11. VHF: CM 3606 up 45' or CM 3611B at 50' (no amp). Pentax K-1000 camera.




### Photo News

December 1995

Equipment:

R-7100 w/video adapter, misc. Zenith TV sets c.1979-82. Screened CM 7' dish @85' w/UA-900 preamp. CM1110 @80' w/PA-1975 preamp. Vertically polarized 5 el lowband @10' w/CP-3800 preamp.



Stephen West, 1077 Sandy Narrows Ct., Virginia Beach, VA 23454

Oct	tobe	r 19	95	Oct	tob	er 199	95	
19	tr	0100	WWMB-21 SC	24	tr	0700	WUNE-17	NC
			W -54 ?? TBN				WOLO-25	
			W56?? Goldsboro, NC Rel.			2300	WFXG-54	(SC)
			W59BA NC TBN			0500	WACH-57	SC
23	tr	2000	Boston, Philly	27	tr	0800	Columbia	a, SC

Comments: I missed any FL loggings on Oct. 23rd, conditions were good from SC to MA but signals were fading a lot. I just bought a used top of the line RS antenna for VHF for \$30. I am considering replacing the PA-4975 amp for UHF with the AP-4800, since there is not much local signals to overload amps here.

12

13

Page 2

# FM NEWS December 1995

### editor- GREG CONIGLIO 5100 GLENWOOD DRIVE WILLIMASVILLE, NEW YORK 14221 e-mail: coniglio@geog.buffalo.edu TIP DEADLINE - The 10th

Many of the items listed in this column are taken from the publication: M Street Journal - 304 Park Ave. So. 7th Floor - New York, NY 10010 PHONE (212) 473-4668, FAX (212) 473-4626

KEY: & satellite programming AF: new freq allocation accepted for filing	GA: granted amendm allocations GE: station was gran GX: granted replacen	ted extension ment of expire	n of a CP	PC< a power change (decrease) PG>: power change granted (increase) PG<: power change granted (decrease) QC: frequency change for this station
for a new FM license CC: call change/new calls assigned CL: city of license change granted CO: new xmtr co-ordinates CX: a CP has expired, and is cancelled C1, C2, etc. change in class status DA: directional antenna DE: calls deleted, license returned to FCC FC: station format change	LC: filed for license t MC: multiple-city leg NC: no change yet. O pending gra ND: non-directional NO: station is not on NS: a new station gr OSA: one-step applic NW: new station sig PA: proposed amend table of allo PC>: a power change	gal ID on a reported int/change. the air anted a licens ation ns on the air <b>dment</b> to char opations	QG: frequency change granted RA: station returns to the air RE: station requests extension of a CP RX: station requests re-instatement of an expired CP SG: slogan change or update SI: station is silent XA: disimssed amendment to the tabl of FM allocations XC: station changes xmtr site XG: station granted a transmitter (xmtr site change	
		ARKANS	SAS:	
	DSTATES	Blytheville Jonesboro Jonesboro	*NS 9 *NS 9 KDEZ 10	1.1 1 kW, 154ft. Amer. Fam. Assoc 0.5 1 kW, 244ft. Amer. Fam. Assoc 0.5 QC from 100.3 now C2. 26 kW
		4071 Malvern:		7 / 90-41-38 3.3 adds Jones CD Country (&)
ALABAMA:		Viola:		4.3 GA for class C3
Andalusia: WSTF 91.5 5 kW, 361 ft. C		CALIFOR	5. 10 C	4.5 GA 101 Glass 0.5
Ardmore: ??? 106.7 xltr for WAYM		Arcadia:		7.1 adds Fan Sports (&) (L.A.)
Bay Minette: WAVH106.5 GA to CL. Dap	onne, AL (class C2)	Arnold	KCFA 10	
Birmingham:WMXQ94.5 FC to CHR Capshaw: W251AC98.1 on air: WKDF	102.2 Nachvillo			1.7 PC>265 w, 1414 ft.
Cullman: WFMH101.1 still MONO. no		Burney:	KARZ 10	6.1 adds SMN Hot AC
religion and secular country in mid-		El Cajon:		3.3 CC (ex KECR), FC now to
Decatur: WYFD 91.7 PC> 9.4 kW, 7				OUV 103.3 FL (!), new format soon
C2, XC: 34-47-53/86-38-24		Fallbrook		7.1 adds Fan Sports // KMAX
Florence: WXFL 96.1 FC to urban //	WEUP 1600			4.3 CC (ex KKLF)
Harvest: *NS 88.1 AF			e: KKJT 9	
Huntsville: W201AR88.1 on the air: WA		Healdsburg Hollister:	KAXT 9	
Huntsville W249BB97.7 on air: WEUP		Idyliwiid:		1.3 PG> 1.9 kW. 597 ft.
Huntsville: W289AC105.7 on air: WKDF		Julian:		0.1 CC (ex KBNN)
Huntsville:W300AH107.9 on air:WMOT Meridianville:W???94.1 NW, CHR, "W		Linsday:		3.3 NO-RE (5th)
not sure on the calls for this	AU II WALK SE.J	Los Altos:	KFFG 9	7.7 CC (ex KHQT), "K-Fog"
Trinity: WAZK 92.5 FC to CHR. "W	XQ" (Huntsville)	Mojave:		7.7 FC to new rock (Lancaster)
Trinity: W234AD94.7 on air: WKDF				7.9 FC to news/talk/oldies
Trinity: W238AD95.5 on air: WEUP	92.1 TN		ex KEDY)	
Trinity: *NS 88.1 AF (Amer. Far	nily Assoc)	Rio Dell:		7.1 NO-RX (2nd) F 89.3 NW, cont. Christian (&)
ALASKA:			bispo: KLF	9.3 NC to 6 kW, 259 ft, RE
Anchorage: KSKA 91.1 PG> 100 kW,	615 ft,	Sonora:		9.1 QC to 102.1, class D
XG: 61-25-22 / 149-52-20, class C1		Sun City:		2.9 NO-RE(2nd)
College: KSUA 103.9 PG< 2900w	82 ft.	Ventura:		7.1 adds Fan Sprots // KMAX
XG: 64-52-38 / 147-48-46		Willows:		5.5 GA: CL of Dunnigan. CA (class
Cordova: *NS 100.9 1.2 kW, -423 ft	D.	Yreka:		7.7 NC to 103.9, 3250w, GX
ARIZONA:				C (ex KYRE)
Bisbee: KRMB 90.1 CC (NS) Chinle: KFXR 107.3 NW, SMN Cou	inter ( / P )	COLORA		
Chinle KFXR 107.3 NW, SMN Cou Clifton: KWRQ102.1 CC (ex KJJJ),		Brush:		7.1 NC to 100kW, 869 ft. RE (4th)
Eagar: KTHQ 92.5 NW, CD Coun				01.9PG> 72.1 kW, 2280 ft,
Green Viv: KFMA 92.1 CC (ex KEKO)		a second as an and the second second	38-43-44/1	
Flagstaff KNAQ 91.7 NW, info/class		Fowler:		B.1 AF
Payson: KRIM 104.3 NC to 91 kW.				92.7 CC (NS) 8.1 NO-RE
				7.5 FC to CHR (Denver)
Show Low: KVVVM 93.5 PC? 25 KVV. 1				
Show Low: KVWM 93.5 PC? 25 kW, 19 Window Rock: KWIM102.7 NW, cont. C		Pueblo:		8.9 PC> 72 kW, 2280 ft.

### - happy holidays!! -December 1995 FA ACTUS DISTRICT OF COLUMBIA: **KENTUCKY:** Georgetown:WXZZ103.3 CC (ex WTKT) Washington: WDCU90.1 NC to 36 kW, 567 ft, GE Midway: WAHY107.9 NO-RE Washington: WEBR99.5 CC (ex WGAY), "Bright 99.5" Nicholasville: WLTO102.5 CC (ex WLRO), FC to oldies FLORIDA: Richmond: WLRO101.5 QC from 101.7. CC Bradenton: WDUV103.3 QG to 103.5 class C, 99 kW (ex WMCQ), FC to classic hits (Lexington) 1358 ft, XG: 27-50-32 / 82-15-46 Stanford: WRSL 96.3 QC from 95.9, now C3, Carlos Park: WDRR 98.5 CC (ex WRWX) 12.5 kW, 472', XC: 37-31-27 / 84-52-12 Marathon: WKTS 97.7 CC (ex WDUC) LOUISIANA: Miami: WAMR107.5 CC (ex WQBA), "Amor" Baker: WBBU107.3 PG>4.6 kW Naples: WSRX 89.5 NC to 20 kW, RE (3rd) Baton Rouge: WBRH90.3 NO-RE Palm City: WCNO 89.9 inc. to 613 feet, DA Berwick: KBZE 105.9 PC>4 kW (correction) Pt Charlotte: WVIJ 91.7 PC>2 kW Hammond: WHMD107.1 PG>6 kW Rockledge: WHKR102.7 now ND KHOM104.1 FC to CHR (New Orleans) Houma: Tarpon Sps: WYFE88.9 NC to 60 kW, 466 ft, RE KLRZ 100.3 PG> 50 kW, 318 ft. Larose: GEORGIA: KICR 98.7 PC> 35 kW. 1053 ft. Oakdale: WDDQ 92.1 PC> 4.2 kW, 390 ft, Adel MAINE: XC: 31-08-22/83-20-57 WWBX 97.1 CC (exWYOU), FC to new rock 97X Bangor: WALR 104.7 adds Torn Joyner Athens: Bangor: WHCF 88.5 PG<35 kW, 1620 ft, ND Chauncey: WQIL 101.3 NO-RX (3rd) "NS 89.3 AF Freeport: Coosa WSRM 95.3 NO-RX (2nd) Howland: WSNV103.9 FC to all talk, "Talk FM" (Bangor) Greensboro: WDDK103.9 FC to Jones a/c (&) Portland: WPOR101.9 PG< 33 kW, 604 ft. Quitman: WSTI 105.3 FC to Jones soft AC (&) XG:43-45-45/70-19-30 Ringgold: WMPZ 93.7 adds Tom Joyner (Chattanooga) MARYLAND: Toccoa Fis: \*NS 89.7 AF (Toccoa Falis College) Valdosta: WYZK 96.7 NC to 50 kW, 492 ft, GX (4th) Cumberland: WKGO106.1 sounded more AC than CHR Oakland: WWHC 92.3 CC (ex WXIE), to return XG: 30-48-43/83-31-20 soon with WW1 country (&) HAWAII: MICHIGAN: KAOE 92.7 NC to 50 kW 112 ft XC GE Hilo Bridgeman: WCSE 97.5 FC to country, "Y 97.5" PG< 50 kW, 112', XG: 19-35-33 / 155-07-36, C2 Grayling: WGRY100.3 PC> 60 kW, class C1 Kaneohe: KBLZ 104.3 NO-RE (5th) Jackson: WBHR 94.1 CC (ex WIBM), "The Bear" IDAHO: Lake City: \*NS 104.9 4.6 kW, 371 ft. (non-comm) McCall: KMCL 101.1 FC to SMN Adult Cont. (&) Boscommon: WOON101.1 FC to jones AC // WGRY 1230 ILLINOIS: Sturgis: WMSH 99.3 FC to Jones oldies (&) 100 Canton: 100.9 GA to add class A Tawas City: \*NS 103.3 6 kW, 328 ft. Carlinville: \*NS 90.1 AF (III. Bible Institute) MINNESOTA: Carthage: \*\*\* 92.9 GA for class A KEZZ 94.3 PG> 14.2 kW, 436 ft, C3 Aitkin Danville: WBOM 88.5 CC (NS) XG: 46-41-18/93-35-58 Dwight: WDWT 98.9 NO-GE Babbitt: \*NS 106.7 19.8 kW. 790 ft. Kewanee: WJRE 92.1 PA: to 93.9 class A. 6 kW "NS 92.5 AF Buhl: \*NS 98.9 6 kW, 328' (WSHY, Inc.) Neoga Faribault: KCVN 107.5 NO-RX Savanna: WCCI 100.3 FC to Jones CD Country (&) Ortonville: KAHF 106.3 NO-GE Taylorville: \*\*\* 97.3 GA for class A Redwood FIs: KLGR97.7 FC to SMN oldies (&) Upland: WTUR 89.7 NW, religion St. Joseph. \*\*\* 99.9 GA for class A Urbana: WKIO 92.5 PG<11.3 kW, 485 ft, ND Winona: KHME101.1 NC to 15.2 kW, 420', RE XG: 40-01-29/88-08-28 MISSISSIPPI: INDIANA: Forest: WMBU 89.1 NO-RE (3rd) Anderson: \*NS 89.5 400w(v), 364 ft., Ball State Greenwood: WGNL104.3 NC to 50 kW, 492 ft, GE (2nd) Churubrusco:WEJE96.3 CC (ex WKQM), "Edge" Lexington: WLTD106.3 NC to 105.9, C2, 22 kW, RE Greenwood:WGGR106.7 FC to SMN Urban AC, Tom Joynei Saucier: \*NS 91.7 100kW, 981 ft. (Amer Fam. Assoc) Loogootee: WBHW 88.7 NW, religion // WBGW 101.5 IN Wiggins: WCRR 97.9 CC (ex WUSD) Loogootee: \*NS 89.9 AF MISSOURI: Union City: WOEI 88.9 NO-RE (2nd) Birch Tree: KBMV 107.1 PC> 15 kW, 328 ft, C3 Walton: WFRR 93.7 CC (ex WAII) Brookfield: KZBK 97.7 NC to 96.9, 50 kW, GE (2nd) IOWA: Chillicothe: KCHI 103.9 FC to Jones oldies (&) Cedar Falls: KKCV 98.5 PG< 15.1 kW, 423 ft, Festus: 'NS 89.3 AF XG: 42-26-32/92-23-48 KXOQ104.3 CC (ex KOLW) Kennett: Keokuk: KOKX 95.3 NCto 96.3, 90.4 kW, 981', RE (2nd) KTUF 93.7 RA with country Kirksville: LeMars: KKMA 99.5 FC to 70's oldies (&), & talk KBTN 99.7 NW, SMN Country (&) Neosho: New Sharon: KCWN99.9 NW, religion N.Bloomfield: \*NS 90.3 AF Twin Lakes: KTLB 105.9 adds WW1 country (&) Tarkio: KTRX 93.5 FC to cont. Christian Vinton: KLLT 107.1 NO-RX MONTANA: KANSAS: Broadus: 'NS 91.9 113w xttr for KEMC 91.7 Billings Belle Plaine: KANR 92.7 NO-RE (3rd)

Topeka: KWIC 99.3 adds Jones a/c (&)

ft, downgrade to class C3

E.Helena: KHKR 104.1 NC to 5 kW, 653', C3, GE Fredonia: \*NS 104.1 6 kW, 328', KGGF-KUSN, Inc. Missoula: KYSS 94.9 PG>64.566w(h), 13.2kW (v) 2382 ft., XG: 47-01-55 / 113-59-31 Winfield: KKWM 95.9 NO-GE (2nd), PG< 25 kW, 328 W.Yellowstone: KWWF 96.5 CC (NS)

### DECEMBER 1995 TA DETUS - happy holidays!! -NEVADA: OREGON: Henderson: KJMZ 94.1 CC (ex KXTZ) "Jams" Klamath Falls: KSKF90.9 NC to 6500w(h), 2000w(v), RX Nyssa: KGZH 98.7 inc. to 968 ft. NEWHAMPSHIRE: XG: 43-24-09/116-54-09 Concord: WKXL102.3 FC to news/talk/sports Pendleton KWHT103.5 PA: to 103.7 class C1 Conway: WBNC104.5 CC (ex WMLY), NW, country (&) PENNSYLVANIA: Hanover: W272AU102.3 NS-10w(v): WCVR 102.1 Randolph Beaver Fis: WXDX106.7 CC (ex WWKS), new rock "The X" Winchester: WXOD 98.7 PC< 1750w, 613 ft. also adds Howard Stern (Pittsburgh) NEW JERSEY: Charleroi: WESA 98.3 noted with CHR format Hawley. "NS 89.5 AF (Sound of Life, Inc.) Cherry Hill: WSJI 89.5 CC (ex WEEE) Jenkintown: WIBF 103.9 FC, now new rock on its own, Millville: WBSS 97.3 FC to oldies/talk//WKXW 101.5 NJ splitting from the WDRE net. (Philadelphia) Trenton: WWFM 89.1 XG: 40-15-30 / 74-38-59 Lewiston: WJRC 90.9 CC (ex WANU) NEW MEXICO: Mittlinburg: WWBE 98.3 PC< 1.4 kW, 482 ft. Alamogordo: KIID 103.7 CC (NS) Philadelphia: WYSP94.1 FC to talk/rock/sports Armijo: KNKT 107.1 PG< 19.9 kW, 364 ft, class C3 Pittsburgh: WVTY 96.1 "Variety 96"s format is hot AC XG: 35-04-04 / 106-46-50 State College: WKPS90.7 CC (ex WANZ), NW, alternative Central: KNUW 95.3 NO-GE(5th) Uniontown, WPQR 99.3 noted with hot AC format Farmington: KDAG96.9 XG: 36-38-33 / 107-46-54 (1096') SOUTHCAROLINA: Grants: KAHP 103.7 NO-RE Hobbs: KIXN 102.9 XG:32-47-12/103-07-03. Kingstree: \*NS 94.1 6 kW, 328 ft. Sampit: \*\*\* 105.7 PA to add class A class C1, 387 ft., CC (ex KOKN), NW, expected on the air in January with country Spartanburg WSPA98.9 adds smooth jazz, 8pm-midnight LasCruces 'NS 88.9 AF SOUTHDAKOTA: Las Vegas: \*\*\* 96.7 PA for class A Belle Fourche: KZZI 95.9 NW, WW1 adult cont. (&) Socorro: KMXQ 92.9 adds WW1 country (&) Sisseton: \*NS 99.5 50 kW, 492 ft. Truth or Consquences: KSNM 98.7 FC to Real Country & TENNESSEE: NEW YORK: Bristol: WXBQ 96.9 PC>75 kW. modifies DA Bridgehampton: WLIE 102.5 NO-RE (2nd) Colonial Hts: WLJQ105.9 NO-RE (3rd) Henry: \*\*\* 96.5 PA to add class A Champlain: 'NS 90.9 AF Mt.Kisco: WVIB 106.3 CC (ex WMJU) Lexington: WIGH 88.7 NW reading service Old Forge: \*NS 99.7 3.8 kW, 239 ft Mufreesboro WMOT89.5 NC to 100 kW, 584 ft, GE Patterson: WVYB105.5 CC (ex WMJV) Tiptonville: WAAT101.3 NO-CX-DE Queensbury: WSRQ105.7 NO-CX-DE Tusculum: WSMG103.1 6 kW. -223 ft., CC (NS) Rosendale: WFNP102.5 GAforclassA.commerical(strange. TEXAS: the proposer for this change was State Univ of NY) Bandera: KEEP 98.3 PA: to 103.1 class A Salamanca: WORT 98.3 FC to SMN Classic Rock (&) KBLK 92.5 PC> 1.1 kW, 548 ft., Burnet Southampton: WRL189.9 NO-RE (2nd) XC: 30-49-41/98-15-43 Wellsville WJQZ 93.5 PA to 103.5 class A, 6 kW College Station: KAMU90.9 NC to 32 kW, GX NORTHCAROLINA: Dimmitt: \*NS 100.5 25 kW, 328 ft. Hatteras: WYND 97.5 LC Dublin: KSTV 93.1 CC (NS) Hendersonville WMYI 102.5 adds 70's oldies 7pm-12mid. Floresville: KRIO 94.1 PC>25 kW Morehead City: WOT J90.7PG< 24 kW, 486 ft, class C2 FLWorth: KOAI 107.5 PG< 19.9 kW. 1670 ft. XG. 34-46-41/76-52-42 XG: 32-35-05/96-57-46 Robins: \*\*\* 103.1 PA for class A Harker Hts: KLTX 105.5 PG> 7.8 kW, 587 ft, DA. Sanford: WFJA 105.5 PA for 103.1 class A (counter dass C3, XG: 31-05-38 / 96-34-51 to the Robins. NC proposal) Hempstead: KEZB105.3 NO-RE (2nd) Semora: WPXX106.7 CC (ex WQVA) Hondo: KRBH 96.5 PA: to 105.9 class A Wadesboro: WRPL 93.5 NW, religion (B.B.N.) Karnes City: \*\*\* 103.1 GA to add class C2 Waynesville:WQNS104.9 PC> 245 w, 1581 ft. Lamesa: KIOL 100.3 GA: to CL: Tahoka, TX, class C1 Midland: KQRX 95.1 NW, new rock, "95X" NORTHDAKOTA: Pleasanton: KBUC 96.3 PA: to 96.5 class C2 Fargo: KFGO 101.9 PC< 93 kW, 1000 ft. San Diego: KUKA 105.9 PG> 10 kW, 413 ft, class C3 \*NS 95.3 6 kW, 328 ft. Rugby: XG:27-38-55/98-07-44 OHIO: Sherman: KIKM 96.7 PG> 5.5 kW, 316 ft. Bellevue: WNRR 92.1 SI (because of a fire) UTAH: Brvan: \*NS 90.9 750w, 387 ft. KVFM 94.5 OSA to class C, 70 kW Logan: Canton: 'NS 88.9 AF, Malone College KXRK 96.3 QC from 96.1, class C. PC< Mt.Vemon: WQIO 93.7 FC to hot AC Provo: 38 kW, 2952 ft., XC: 40-36-28 / 112-09-26 Richwood 'NS 104.3 NO-RE, PG> 3.4 kW, 436 ft. VERMONT: XG: 40-18-22/83-19-45 Toledo: WRVF101.5 CC (ex WLQR), "The River" Bolton: WCMK 91.7 LC Marlboro: WAIG 101.5 NO-RE OKLAHOMA: Orleans: W243AE 96.5 NS-3w WCMK 91.7 Bolton Ardmore: KBXZ 96.5 CC (ex KBDM) Royalton: WRJT 99.7 CC (NS) Bixby : KJMM 105.3 GA to class C2 from C3 Edmond: KCSC 90.1 XG: 35-34-24 / 97-29-08 (840') Rupert: WMNV104.1 PC> 2.9 kW (h), 223 ft. Nowata: KRIG 94.3 GA: to 104.9 class A Okmulgee: KTHK 94.1 GA: to class C1 from C2 Sand Springs: KTFX 102.3FCtoclassiccountry.CC(exKTOW) w w where me w 16 -FM 100 -13 AM-

FA ACTUS VIRGINIA: Charlottesville WANJ91.9 NO-RE Martinsville: WPIM 90.5 NO-GE(3rd) WASHINGTON: Moses Lake: KMLW88.3 CC (NS) Pasco: Shelton: \*\*\* 94.5 PA to add class A South Bend: \*\*\* 105.7 GA for class C3 Spokane: KEZE 105.7 FC to new rock Tacoma: KCIN 106.1 CC (ex KRPM) Yakima: "NS 91.1 10 kW, 807" WESTVIRGINIA: XG: 37-42-53 / 80-57-09 Romney: WJJB 100.1 FC to jazz (&), and Summersville: WCWV92.9 FC to rock //WVAQ 101.9 WISCONSIN: Birnamwood:WHET92.9 NO-GE Cornell: \*\*\* 99.9 PA for class C3 CC (ex WJLW) XC: 44-09-30 / 88-17-03 Platteville: WPVL107.1 FC to oldies WYOMING: Ethete: Laramie: \*\*\* 96.7 PA for class A **U.S.TERRITORIES:** PUERTORICO: Aquada: Luquillo: VIRGINISLANDS: Cruz Bay: WDCM 92.3 NO-RE(8th) ALBERTA: Banff: \*NS 103.3 French TIS, 50w/ Banff Calgary: 'NS ??? application for a multilingual FM station (freq. not specified) Falher: \*NS 95.7 670w, French Grande Prairie: CFGP1050 wants 97.7, 70 kW LaCrete: CKYL1 92.1 NS.27w(h): CKYL 610

# - happy holidays!! -Charlottesville WLJL107.5NW, urban "Mix 107.5" Covington: WIQO 100.9 FC to country "Big Country 101" Staunton: WTON 94.3 noted with a/c "Star 94.3" Hoguiam: KGHO 95.3 CC (ex KJET), FC to oldies Omak. KOMW 92.7 PG> 3500w, 1036 ft C2 MANITOBA: \*\*\* 93.7 GA to add class A Wilson Creek: KVYF103.3PA: to 103.5 class C1 Clarksburg: WPDX104.9 see WMQC Westover WV Fisher: WAAE103.7 CC (NS) Hinton: WMTD102.3 PG<368w, 1274 ft. NOVA SCOTIA: Montgomery: WVKM93.3 NW, but didn't catch format. Morgantown: "NS 103.7 9 w. xttr for WTUS 102.7 WV Mullens: WPMW 92.7 adds Jones country (&) ONTARIO: NPR news (NPR's first commercial affiliate) Britt Weston: WSSN102.3 FC to 70's rock, no longer Westover: WMQC100.9 FC, now very upbeat AC good variety of songs 1985-current // WPDX 104.9 DePere: WKSZ 95.9 reported SI (expected back soon) Fond Du Lac: KFIZ107.1 FC to gold based AC Menomonie: WMEQ92.1 FC to WW1 adult rock (&) Neenah: WROE 94.3 PC> 13 kW, 459 ft, DA QUÉBEC: \*NS 89.5 100 kW, 1771 ft. WNNV105.5 NC to 1079 ft. (RX) WZOL 92.1 PC>4.6 kW, 915 ft. CANADA YUKON: \*NS 101.3 English TIS, 50w. Dawson Cty: \*NS ?? TIS for Yukon R. Ferry

Peace River: \*NS ??? French community station

Rainbow L: \*NS ??? two low power into stations

DECEMBER 1995 BRITISHCOLUMBIA: Cheslatta IR: VF223097.1 requests 95.1 Kamloops: CBPL 101.9 wants PG>10w (weather relay) Nakusp CKKC 1390 wants an FM freq. w/44 watts Nanaimo: CKWV102.3 PG<1.3 kW Parksville: CHPQ 99.9 PG 1.1 kW Pemberton: CISP 104.5 PG>400w. (-215m) Vancouver "NS ??? application for a multilingual FM station (freq. not specified) Victoria: CKKQ 100.3 PG> 47.6 kW Portage la Prairie: CFRY 920 QC for 93.1.27 kW, but NOT to replace 920. They will simulcast. Waasagomach: CBWD105.1 PG<910w. 39m. NEWBRUNSWICK: Clair: CJEM1104.3 NO-CX-DE Moncton: CKUM 93.5 QG from 105.7, 250w, 30m St.Leonard: CJEM2 95.1 NO-CX-DE NEWFOUNDLAND: Labrador Cty: CBSI493 1 NS.230w, QG from 1240 Labrador Ctv: CBOQ98.3 NS.260w, QG from 1490 Sydney: CHER 102.3 QC from 950, 61 kW Attawapiskat 'NS 107.1 English/Nativeprogramming Barrie: CFJB 95.7 PG> 96.3 kW. 107m CBEZ 107.7 NO-CX-DE North Bay: CKAT 101.9 reg. 30 min/wk of French prog Parry Sound: "NS ??? to be Environment Canada St.Catherines:CKEY101.1NS.booster for CKEY Ft.Erie Sudbury: CJMX 105.3 reg. 30 min/wk of French prog. Sudbury: CJRQ 92.7 reg. 30 min/wk of French prog. Timmins: CJQQ 92.1 reg. 30 min/wk of French prog. Timmins: \*NS 102.3 NS, 84 watts Toronto: \*\*\* 99.1 there has been activity on taking new applications for this old CKO freq. No more details. SaultSte Marie: CJQM 104.3 reg. 30 min/wk of French prog. Winsdor: CJAM 91.5 PG>456 watts PRINCEEDWARD ISLAND: Charlottetown:CIMN90.3 NS. 50 kW Acton Vale \*NS 89.7 600w Bromptonville \*NS 89.5 600w Cookshire: "NS 88.1 600w Gatineau: CKTF 104.1 PG> 19 kW LaPatrie: \*NS 88.5 600w Piopolis: \*NS 89.1 600w Plessisville: CKTL 95.7 1 kW. QG from 1420 Ste-Anne-des-Montes: CJMC 100.3 16 kW, QC from 1490 Sherbrooke: "NS 89.7 600w Vald'Or: CHOA196.5 PG>10 kW Valleyfield: CKOD102.9 QG for 103.1 (which means CHAA Longueil will have to move) Weedon Cntr:\*NS 92.7 600w Winsdor: "NS 88.1 600w Beaver Crk: \*NS ?? wants stations on FM for weather and road conditions information (also one applied for Destruction Bay)

Stewart Crossing: \*NS?? wants low power FM for tourist/historic info on the Silver Trail 391.1

297 VICTORIA STREET, TORONTO, ONTARIO MAB 1W1

### TA DEWS

### - happy holidays!! -



QUINTANAROO:

Puerto Morales: XEQOO 90.7 is // XEQOO 1050 AM SG "Radio Pirata", power is 3 kW, transmitter at studios, Avenida: Rojo Gomez 801, Puerto Morales, Quintana Roo.



### THANKSTO BARRY FINKEL AND THE NATIONAL RADIO CLUB!!

\* - only during a conflict with another event

KESZ	999	AZ	Phoenix	Cardinals(EE)
KVVA	107.1	AZ	ApacheJct	Cardinals(SS)
WZGC	92.9	GA	Atlanta	Falcons
WDOK	102.1	OH	Cleveland	Browns*
KVIL	103.7	TX	Dallas	Cowboys(EE)
KCFX	101.1	MO	Harrisonville	Chiefs
KEEY	102.1	MN	St.Paul	Vikings
WBCN	104.1	MA	Boston	Patriots
WCDQ	92.1	ME	Sanford	r annois
WKVT	92.7	VT	Brattleboro	*
WCFR	93.5	VT	Springfield	"
WZMX	93.7	CT	Hartford	11
WRKI	95.1	CT	Brookfield	#
WCQL	95.3	ME	YorkCenter	
WDEV	96.1	VT	Warren	
WINQ	97.7	MA	Winchester	*
WHMP	99.3	MA	Northampton	
WKIT	100.3	ME	Brewer	
WRNX	100.9	MA	Amherst	
WBHG	101.5	NH	Meredith	
WCIB	101.9	MA	Falmouth	*
WQSS	102.5	ME	Camden	"
WMDI	107.7	ME	BarHarbor	-
WXRK	92.3	NY	New York	Jets*
WYSP	94.1	PA	Philadelphia	Eagles*
WVTY	96.1	PA	Pittsburgh	Steelers
WOBG	105.7	WV	Salem	
WPQR	99.3	PA	Uniontown	
WCUC	92.7	PA	Clarion	
WPIG	957	NY	Olean	Bills
WQYK	99.5	FL	TampaBay	Buccaneers
WJFK	106.7	VA	Manassas	Redskins
WLIF	101.9	MD FL	Baltimore	1
WKQL	96.9 105.5	FL	Jacksonville	Jaguars
KSD	93.7	MO	St.Augustine St.Louis	Rams
WOOZ	99.9			# Kams
KCLR	99.3	MO	Harrisburg Boonville	*
WZGC	92.9	GA	Atlanta	Falcons
KLKL	92.1	LA	Benton	(CFLPirates)
WHMA	100.5	AL	Anniston (CFL	
141 1141	100.5		runnaion (Crt	

 Thanks again to all of you who have participated by sending station updates during 1995! Your efforts are appreciated by the membership of the WTFDA! Special thanks also to M Street Journal for another great **18**

taps!! - DECCATER 1995 I vear!! They do a great job supplying this column with

information! Other thanks for this month's column Dr. Bruce Elving and his FMedia! (another quality publication). Doug Smith for more great Canadian info. Phil Bytheway's e-mail AM DX bulletins for the Mexicanitem (contacthim if you are interested at the e-mail listed in this month's Internet column), and to everyone else who has helped out! Last but not least, thanks to all the volunteers who assisted in the VUD this year. the editors, publishers, contributors, etc. Oh, and a special thank you to Matt Sittel for putting together an excellent club survey! Response exceeded expectations byfar, and hopefully we can get a better club out of this! Thanks to all of you who participated as well!

 Leslie Wood writes with some FM questions. Yes.
 WLBW 92.1 is located in Fenwick Island. Delaware, as you suspected (simulcasting 105.5 in Salisbury, Md.) Leslie also heard ane-skip station identifying as "KS95". There is no mention of what frequency this was, but I bet you heard KSTP 94.5 St. Paul. Minnesotal

 While we are on the subject of Minnesota. Ronald Purdue writes about 93 7KEGE Minneapolis. Seems they have hardened up their modern rock format a bit, adding more bands like Pearl Jam, Nirvana. Stone Temple Pilots, etc. Ronald notes that they sound a bit more like the old format on that frequency. KRXX '93X' Will they go back to that format? If anyone in that area knows any inside scoop on KEGE, let Ron know!

 Yet more Minnesota! Bruce Elving writes about his recentadventuresintheworldofFMallocation.Seems he has sold his interest in 92.1 A Hermantown, MN to Harbor Broadcasting, J. Thomas Lijewski is the sole owner of Harbor Broadcasting, the only applicant for 92.1 Hermantown. He is also general manager for WRSR 104.3 Two Harbors, MN, a new station on the air with jazz, as "Smooth FM". Bruce will now work on moving his licensed translator (W208CT 103.9 Hermantown, MN) onto the Duluth antenna farm. possibly as a relayer for WRSR 104.3. KUMD 103.3 has not raised any objection, other than to state that Bruce would have to correct any interference problems should they occur. Thanks for filling us in Bruce! NeilGriffinmentionedthatKUNI90.9CedarFalls.IA was off the air for four days in late October, because of transmission line problems, according to the UNI Northernlowan. Part of the delay returning to the air was finding a crew that would work on the 2000 foot tower, located in Walker, Iowa. KUNI's repeater KUNY91.5MasonCitydidremainontheair, because it is fed by a STL from Cedar Falls. KUNI's translators wereoff the air, however, because they are fed off-air. Mike Bugaj sends a September 29th article from the Hartford Courant about American Radio Systems impending purchase of WTIC AM/FM in Hartford, for \$42 million This can be done thanks to changes in ownership rules expected to be passed by the FCC ARS also owns or controls some other Hartford stations. WRCH 100.5, WNEZ 910, and WZMX 93 7 The addition of these stations would give ARS34% of the radio market. ARS was formed in 1993 by the merger of Atlantic Radio, Stoner Broadcasting System, and current manager David Periman's Multi-Market Communications. ARS also owns stations (and duopolies in many of these cities) in Boston. Austin, Baltimore, Buffalo, Rochester, Dayton, and West Palm Beach, and also has the radio rights to the Boston Red Sox. No big changes are planned at either WTIC station.

### EASTERN TV-DX Stephen West 1077 Sandy Narrows Court Virginia Beach, VA 23454

December 1995

Deadline: 5th

DX has dropped off. Reports of the September 30th tropo are still coming in. Roy Barstow saw Orlando on October 23rd and has surpassed the 500 station mark!

Harry Hayes, 9 Henry Street, Wilkes-Barre, PA 18702

Equipment: 1971 RCA TV, screened 6' dish in attic w/RDX Labs UA-901 amp.

October 19	95			
	CITY-TV2-31 ON (282 m1.) WVIT-30 CT (168)		WTIC-61	

My UHF system was down a good 2 months as I replaced my sick PA-4975. The UA-901 w/22 db gain pulls in at least as much as the 4975 did and I get virtually no overload without using the 2 heavy duty traps that I needed on the PA-4975. From here I can look out my bedroom window and clearly see the towers for 16, 22, 28 and 44 plus 38 and LP channel 54 are just as strong. Also of note: 2 new low power stations are viewable here. One on channel 27 NNW of here w/a fairly strong signal but no audio (apparently buried under 28's carrier) and carries ESEN-2. On channel 67 I have a weakish station towards Scranton which carries PCTN and Warner Bros. Net. No other IDs seen. The VUD lists WSWB-64 about to come on w/warner Bros. but low power. When I first came across this I thought it was this. I can't imagine why this would be on channel-67. Regards.

### Robert Seybold, 76 E. 6th Street, Dunkirk, N.Y.

September 2 - AM tr to Kalamazoo, Grand Rapids, Flint, Madison 21, Ft. Wayne, Chicago 26 & 60, WMCU-14, S. Bend, Wisc. 51 & 52, WSJV-28. Mid-day: WBGU-27, Sandusky, Toledo LPTVs, Montreal 35 and other Can. stations to NE. PM - Okla. 14, Michigan and Indiana.

September 19 - PM tr to Indiana, Montreal 17 & 35, Ottowa-33, FF 16?

September 28 - Montreal, Indiana, Chicago weak, other Can. U's to N.

September 30 - PM tr to east, including York, Allentown, Scranton, Philly, Elmira, Utica, Altoona, Smithtown, Newark-68, NJ 52 & 65, WMBC-63 NJ, <u>WHEP-62</u> MA, WEDN-53 CT, WNAC-64 RI, <u>WUNI-27</u> MA, Boston, <u>WTVU-59</u> CT, <u>WTXX-20</u> CT, WVIT-30 CT w/ WLIG-55 NY, <u>WZBU-58</u> MA, <u>WCDC-19</u> MA, <u>W14BG</u> Newark, DE, WTWS-26, WETA-26 DC, WDCA-20 DC, many translators, many UNIDs, DX continued until 0400, Oct. 1st.

### Dave Nieman - Ho Sta Geh Road - Rock City New York 14749

Equipment Teknika 6510 tuner into a RCA 19" b&wTV. Channel Master 3617B VHF antenna et 15 feet AGL on a Radio Shack rotor, Belden RG-6 coax feed into a Winegard FT-7600 FM trap (set to 95.7MHz) and Winegard DA. 205 distribution amp. Antennacraft P-7 UHF antenna at 70 feet AGL on a Alliance HD-73 rotor. Winegard PA-4975 preamp and Belden RG-11/u coax feed AU loggings are new. New call {KKK}.

	tober					Oct	ober	1995			
9	Tr	0830	W50BF	PA	114	28	Tr	1600	W14??	PA	22
			Sharon (W	PCB-40)					see note		

NOTE: LPTV seen Saturday the 28th afternoon with 'TBS' logo and programming that was time shifted. Sunday morning running 'Nick at Nite'. I would guess station location to be in Pennsylvania. Signal is weak with some fading (at the top & bottom of the hour) but never a total fad out. Antenna heading was 145<sup>s</sup>.

About three weeks earlier I seen a channel 14 carrying WGRZ-2 Buffalo Beat reception was in the direction of WGRZs tower (355<sup>4</sup>). This signal also faded in and out. Someone's wireless rabbit?

Dave.

Eastern TV-DX	1 No. 01720 (P.O. Box 1726)
Russell Miller, Amit. Fouin: Shack Site-12	y Ne. 04730 (P.C.Box 1736) " Alaron (12 volt)
VHF-Modified	R.S. Ant. C.M. 18 db P.A. 300 ohm 760'ASL.
UHF-Modified	R.S. Ant. C.M. 18 db P.A. 300 ohm 760'ASL. R.S. C.R. Winegard 28 db P.A.(12 volt P.S.)
Es-M.SQuant	um 1110-18 db P.A. (CM) 685' ASL.
Tr	
September 30, 95 (00	00-2345) -39,W45AL-45,WFXT-51,WMTW-8,WGME-13,WCSH-6,
128100: ***********************************	1AC-51,W18AY-18,W30BF-30,W33BD-33,W41AY-41,
57AQ-57.W61AO-61. 7	BN-21, ?TEN-21(Two)!, ?TEN-19, ?TEN-14, W14AB-
4. (W14AB Translates	WCEB-10(MPTV)not WMEA-26 or PLUS as it is
called. Apparently W	14AB translated WJAR-10 while MPTV was off
the air during the A	ugust 20 opening. I also verified WITN-7-
	20 opening (No P.A. problems).
New Hampshire WNDS-5	0,WMBU-21,WGOT-60,WENH-11,WEKK-52,WMUR-9.
Vermont WVNY-22, WNNE	-31 .
Massachussetts:WCDC-	19,WFXT-25,WUNI-27,WLVI-56, WABU-68,WHSH-
66,WM	FP-62, WZBU-58, WWLF-22, W32AY-32, WSBK-38,
WGGB-	40,WGBX-44,WGBY-57, WHDH-7,WINE-6.
Rhode Island:WJAR-10	WNAC-64, WPRI-12, WSEE-36, WINE-48.
	WTWS-26.WTIC-61.WHAI-43.WVIT-30.WEDW-49. WEDH-24.WFSB-3.WTNH-8. MTVU-59.
	H-23, WPIX-11, WHSI-67, WLIG-55, WTBY-54.
	WXTV-41, WGTH-48, WNJK-50, WH2C-63, WHJS-23.
	WPHL-17,WGBS-57,WCAU-10,WLVT-39,
Delaware :WHYY-12,W14	HGT14,WTGI-61.
Maryland WHS4-24, WBA	L-11, WEFF-45, WBOC-16.
Virginia WRLH-35, WHR	10-15.
Tr	
October 1,95(0700-12	200)
	rday, stations up to 300 miles are over-
powering. Many relog	a from yesterday, plus:
Massachussetts:WCVB-	•5•
Maryland : MEEB-67.	
October 1,95 (2053-2	300)
More of the	same plus:
Que bec-CIVK-40, CBGAT	-44,CBVF-16,CIVB-22,CBVR-27,CIVS-24.
New Brunswick: CHAUT	V2-31, My mystery 31! Thanks to Roy
Barstow for solving	my oversight.
Tr	
October 2,95(0005) Still strong	to Philly
Still strong October 2,95 (0800)	to marry.
Still strong	to Connecticut, no farther.
October 2, 95 (2035)	
Nova Scotia-CBHFT-58	
Ms	thing like a Quantum
October 9,95	for fighting interfer- ance.
0108 KDKA 2 Pa.	011/0 F
0230 WJEK 2 MI.	
E <sub>s</sub>	-
October 12, 95	
1010 WESH 2 FL.	Today's Tetration Country
Tr (Local)	
October 14,95	
2350-2352	
CBVT 11 Qu 172	
WENH 11 NH 243	
C3HT 11 N3 167	
CINF 11 NE 59	
CEGHT11 Qu 250 CFER 11 Qu 178	
CBAFT11 NB 149	
Seven Ch. 11's.	

THE LAND

「日日日日日日日日日

20

December 1995 Tr October 15, 95 0146 CKCD 7 NB(ATV) 0203 CHCR 4 NB 0220 CBGAT? Qu 0249 CIHFIO N3 Ms October 16,95 Many Unidentified. 0138 2 UNID--Bud Schmidt Buick ??? 0226 CIII 2 On. 0226 UNID 2--"Blank screen" with Vertical bar on left side. I've seen this many times who is it ???????? 0229 CIII 2 On. (GLOBAL) CB's. 0244 WFMY 2 NC 5 Day Weather + logo. 0315 CKCO 2 Cn. 0327 CKCO 2 On. 0330 CKCO 2 On. 0344 CKCO 2 On. 0348 UNID 2 H.S. Fortunately WLB2 Bangor 2 is off the air for only a few hours a week, or I'd spend my entire life reviewing Ms. tapes. Ms October 23, 95 0203 WHAR 2 Md. Loc. Ad +(410) A.C. 0213 CIII 2 On. C (Logo) +GLOBAL Television? Network? 02 59 WFMY 2 N.C. 2 Logo +sports Tr October 24, 95 2215 CHFTV 9 NS. 2220 CEMT 12 NS. I have my best luck with Ms by offsetting to the south of the desired area by a good amount. Tr October 27, 95 (2000-2345) Strong to eastern Ma. east Ct. R.I, Boston VHF strongest I've seen so far.<u>UNID</u> 34 showing Home Shopping???????? Is W34AF on the air? No phone listing! Maybe it's new? Never seen before. Was weak for almost 2 hours. Appreciate help on this one. (coastal).

Eas	iter	n TV-	-DX								December 1995
Roy	Ba	arsto	W, P.O. 1	Box	2488, Teatic	ket	t, M	lass.	02536		
		nber :						r 199			
			WMGC-34	NY					WAVY LP	TVs	
			WNEP-16						WUNM-19		
		2130	WBFF-45	MD					WUNJ-39		
		2230			(WCAX-3 VT)			2200	WNCN-17	NC	
			W36AX	VT				2300	W51BH	VA	(WPEN)
		2300	W16BC	NH	(WMUR-9 NH)	13	tr	0025	WCVE-23	VA	
		2305	CIVS-24	PQ				0210	W56CS	VA	
		2310	CFKS-30	PQ					WLFL-22		
		2320	WHRO-15	VA				1910	W59CE	VA	(WAVY-10)
		2335	W18AE	V.T.				1930	W24??	VA	(WAVY-10) Note #3
			WEKW-52					2105	W51?? B	ОX	S. of Philly
30	tr				Note #1				WBFF-45		
		0130	WETM-18	NY				2300	WUNM-19	NC	
		0200	CBHFT5-	46 1	4S	14	tr	0030	W42AC	VA	(WVPT-51)
		0230	CBAT-4	NB							(WMHT-17)
			CBAFT-5 WBNG-12					1640	W23BC	NJ	Box
		1500	WBNG-12	ME				1710	W18AE	VT	
		2030	W30BF WUTR-20	NV		19	++	0120	WNCN-17	NC	
			W33AK				-		WNRW-45		
									WUNF-33		
		er 19		1.00					W40AZ		TBN
1	tr	0000	WRLH-35	20.00	(7177 B		-	20.45	112 4 2 2	110.00	
		2200	W41AY	ME	CHA	22	tr	2045	W3422	HSS	Note #4
		2315	WDRG-24	VA.	Amer. Glad.	23	tr	2155	WCCB-18	NC	
2	tr							2200	WEBA-14	36	
		0040	W18AE W38CB W52AB W63AM	VΤ					WLTX-19		
		0130	W38CB	NH	(WMUR-9)				WUNJ-39		
		2300	W52AB	VA					WKCF-18		200
		0.050	W63AM	VA				2345	WTVX-34	FL	(t)
		2350	WYDO-14	NC		24	tr	0030	WCNC-36	NC	
3	tr	0030	WTAT-24	SC							3/4 C.B.
			WUNJ-39					0215	WSFX-26	NC	
			WRAZ-50						WLTX-19		
		0115	WPDE-15	SC					WWPB-31		
		0300	W56CS W19BM	VA				0325	WVFT-27	VA	
		0.2.2.5	WLFL-22	VA	BOX			0400	WGPT-36	MD	
		0335	W51BH						WFPT-62		(WGBS-57)
		0430	WSFX-26								Doogie Howser
					(WYDO-14)				WTOG-44		
		0530	WFAY-62	NC	Note #2)						Note #5
		0624	W69??	VA	(WAVY-10)	27	tr	2100	W16BC	NH	(WMUR-9)
		0701	W65CP	VA	н						
	2	2000	112000	ME	DDC				CBHFT5-		
.9	τı	2000	W39BQ WVTB-20					2240	CIHFTV:		4 NS (t)
		2010	WVNY-22						10, 21	0 2	4 NS (L)
		2010	WUTR-20		Note	a #	1 -	W15B	K is for	mer	WHED-15 NH, PBS,
					ales DD/	5	w181	BO Pi	ttsburg,	NH	PBS // WENH-11.
11	tr	0120	WUNP-36								
			WNCN-17								-14 NC audio and
			WRDC-28			1 1	nst.	rumen	ts, not	muci	n Video.
		2005	WVIR-29	VA	NOL	e #	3 -	ment	ioned Ba	ywa	tch and WCMS-FM.
					(Roy, t)	his	is	WPEN	TV like	Ch	s. 51 & 68 VA,
					I have	se	en	this	but Doug	ha	s no record of it.
N	22.1		12122 112			2022	dur i	1211220			Man Dadford W
NOT	ce i	4 - 1	W3477 HS	5 1	rhis is in st	tea	dy 1	to ex	cellent,	IIC	om New Bedford, MA.
Cor	nmer	nts: (	October	2310	d was the bes	st	nia	ht of	DX this	se	ason, WKCF-18 and
WTY	/X-	34 FL	were in	and	d out all nic	tht		(nice	going!	SW1	I have finally
					tion mark, it						
	-				)7 87th Stree					_	
											0.000 -001/0.00
TT 147 1	705	A wit a	videos a	nd 1	TVe logged b	no la	aw (	7h 1.	A aro al	1 1	am receiving.

"W17BM w/ videos and ATVs logged below Ch. 14 are all I am receiving. I hope reporters keep a uniform reporting style." (Ditto, sw)

continued on page 13....

# WESTERN TV-DX

		t 1995		, 1)(	11.4	0, Macomb, IL 614	CDT	22	
	-		WPBT	2	FL		1168		
	~~~		WESH		FL		956		
		1040	KDBC		TX		1055		
			KMOL		TX		890		
			WDSU		LA		735		
			WKRG		AL		700		
05	Es	1928	CKCK		SA		970		
			KTXT	5	TX		778		
		1936	CFRN		AB	See note #1	1405		
12	Es	0247	W67CY	67		TBN: Elkhart	256	E	
		0400			z				
		0415	LPTV/	xlt	rs l	MN/IA/NE see not	e #2		
				31:	NE	Lincoln; 3ABN	316		
19	tr	0210	<b>KFXA</b>	28	IA	new calls, test			
					GA		578		
						Clarksville; TBN			
20	tr	2057	W69AV	69	MI	Leeland;WCMU-14		23	tz
						best ever	401	1000	
						Iron Mtn.	395		
						Iron Mtn.	395		
						Iron Mtn.	395		
						Iron Mtn.	395		
		2350	W42CB	42	MI	Hesperia; WXMI-			
	10.0						318		
21	tr	0031	CICO				610		
						Iron Mtn.; Disn			
		0130	CICA		ON	l. see mpte ∉3	395 610		
		0157				Battle Creek;	PIU		
		0101	HEVRO	20	141	SABN	311		
			CIII	27	ON	Global CB TP	685		
		0200				Escabana;	000	0.0	
						WLUC-6 s/off	400	25	tr
			CICO	18	ON		511	20	tr
			tons o	of 1	MN :	altrs incl.		30	LI
			Granit				395		
		0310	CFTO	54	ON	Bobcaygeon ;	12122		
						CB TP w/ID	679		
			K54DJ	54	OK	Edmond	500		
		0338	R59ES	59	AR	<pre>Hindsville;</pre>			
			and a local distance			"RPBI" see note	84		
		0341	K45EI	45	AR	Bentonville &			
						Rogers; rel.	345	Set	pte
		0347	CFGC	11	ON	Sudbury; Global			tr
						ID slide	636	-548	
			unID	1000		see note #4			
			CFTO	21	ON	Orilla;			
						CB TP w/ID	641		
			unID						
		0423	CIII4	4	ON	Owen Sound; Glo		19	tr
		12722220	110000000	- 23	3 68	ID slide	572		
		0437	CICE16	2	9 01	Pembroke; TVO			
				-		ID slide	777		
		0453		55			748		
				35			456		
				14			583		
		1300	WQLN			34 g sa	562		
	1000		WEWS OKC U	5	OH	rare (on top)	475		
			OKC U!				510		

-		em	all	113	(415)851-70	
			_		(413)031-70	51
r	0100	K64BS	64		Concordia; ROOD	
					(but w/KWTV-9)	
					Medford; KETA-1	
					h another ch.13)	
	0255					645
		KUVN				618
				TX		645
		K22EM	22	OR	Norman; The Box	500
		RODER	66	OK	Bartlesville-Der	
				-	Antenna-66	384
		KD6FC	56	NE	Grand Island;	1923
					bulletin board	404
	0330	K22CP	22	ZKS	Salina; KAKE-10	386
	0357				/IA? Disney ch. !	STV
		RSZER	52	-NE	Columbus;	-
		-			CNN (STV)	332
					/IA? Nashville /:	
	0445	K24	29	NE	/IA? Discovery /	STV
	0100				Neligh; KOLN-10	
f	0100	CFMT CBLN	03	ON		510
	0200	CBLN	40	ON	NAMES OF A DESCRIPTION OF	511
	0200	anto	8.8	SW	"America's Praye	er-
	0210				813)531-???? ph	
	0210	unip	53	TMS	? Ad for Vicksbur auto show	rg
		W48AA	48	WV	Keyser; WNPB-24	
					CB TP w/ID	617
	0320	WWCP	8	PA		615
					Little Rock;	9/348
					A. see note #5	404
		lots d	of 1			
	0800	K56FC	56	NE	Grand Island; bb	404
	1630	WQLN WFXP	54	PA		562
	1820	WFXP	66	PA		562
r	0600	CFMT	69	ON		510
		CBLN	40	ON		511
r					WCCO-4	
					Willmar £	
					xltrs in.	
	0524	unID				
					eded St. James?	
	0537	K19CA	19		St. James; KEYC-	-12
						322
		Redwoo	od 1	Fal:	ls, MN mltrs in	302
	nber 1	995				
	0245		14	L.B.		583
1		WRMG	42	BT.		527
		WITO	21	AT.		527
		WIGAM	36	1753	Memphis; The box	
	0500	WXVT	15	MO	samphirs ( The DOX	469
	0000				s/on	
	0156					578
e.	0120	WCOV	20	AL		611
						527
		W67C0	67	AL	Buntsville;	and the second
						455
	0310	WHLT WMAV	22	MS		645
						425
		W47BP	47	MS	Hattiesburg;	(1) (2) (2) (2) (2) (2) (2) (2) (2) (2) (2
						633
		'n	MA	8-15	offset .765	
	0332	W53AF	53	MS		416

Victor Frank 12450 Skyline Blvd.

Woodside, CA 94062-4541

email frank@sneezy.sri.com

Western TV DX Jeff Kadet's report continues. Notes:

1. giving "channel 2" IDs for some reason (on local cable ch. 2?)

 St. James, Granite Falls, Austin, Redwood Falls, Jackson, Worthington, MN xltrs in plus the Columbus, NEs (322 mi). The Columbus xltrs come in so often here that they'll no longer be listed unless it's a new logging.

3. Must be nice to live in Iron Mtr. None of the premium channels are scrambled.

plus all the other KPBIs except for ch. 46 which remains elusive in part due to WHSL.

5. the best Canadian tropo opening experienced here but 2 unIDs that could have been new loggings got away. The ch. 15 had a very distinctive warble tone which became a solid tone at 0400. The ch. 34 was some kind of a TP but the video was just never in well enough to ID. CICE-29 is my furthest Canadian tropo.

conditions were enhanced in so many directions it was difficult to get anything decent.

Not a heck of a lot of good tropo ducts in Sept. or Oct. (today is 10/30) considering the time of year, but I have been out of town a lot, so may have missed something. Frank Merrill and I had some good stuff on our way back from the NRC convention in Colorado in early Sept. and his report should be in last month's VUD.

I was able to ID many of the unIDs from those two great openings in July thanks mainly to Fred McCormack, Doug Smith, and a gentleman who lives in Memphis, TX who seems to be an expert on nw TX and sw OK xltrs. I got his name from the engineering dept. at KOCO-5 while trying to find out where they were coming from when they were seen on ch. 44. I believe this man is involved in the maintenance of many of these xltrs but for some reason many of them do not show up on various FCC databases.

Anyway, I was able to ID these unIDs from last July (all new loggings): 7/10 K61GJ MD Aurora Branson ads 297 7/11 K23DU AR Harrison TEN 322 7/12 K26CS MN St. James; TBS (STV) 322 K15EB MN Worthington; KTTW-17 but w/KDSM-17 337 K57GE MN Jackson; KLGT-23 310 KS9FN MN Jackson; WFTC-29 310 K33EC MN Frost: WCCO-4 273 K63AU MN Granite Falls; KMSP-9 STV 390 7/13 K48FF NE Columbus; A&E 332 \*K53AO MN Olivia; KARE-11 366 7/14 K27EW IA Iowa Falls; Fam. Ch. (STV)201 7/28 K53DS OK Lawton; Prime Sports 593 7/29 R57 OK Hollis; KWTV-9 626 K57GN IA Iowa Falls; "Request" STV 201 R68 OK Sayre; KWTV-9 605 R44 OK Canute; KOCO-5 580

7/29	K55	NO	Hollis; RFOR-4	626
			Elk City; KJTL-18	586
	<b>K36</b>	TX	Memphis; KCIT-14	669
	K49BB	TX	Booker&Darrouzett KAMR-4	591
	K31EE	<b>RS</b>	Garden City; KSAS-24	573
	K54	TX	Follette; KCIT-14	621
	R56AY	OK	Beaver; OETA	601
	X66AB	TX	Booker & Perryton; KAMR-4	625
	K64AC	TX	Booker & Perryton; KFDA-10	625
				556
7/30	K53EV	MN	Jackson; KARE-11	310
110-020-0	K25FA	IA	Iowa Falls; X-Rated (STV)	201
	K31EF	MN	Frost; KLGT-23	273
	R61GE	MN	Jackson; KSTP-5	310
	K34DR	SD	Bumboldt; KTTW-17	

Some of the other July unIDs were either phantom xtltrs, relogs of xltrs rebroadcasting other stations after their primaries went off, or MN stations which broadcast newscasts from other stations. But there are still a few which haven't been IDed yet which still could be new loggings:

```
K45 sw (central MO or OR?) Family Net
K56 ssw (MO or AR?) Kaleidoscope KTV Net
K20 sw (MO or AR or OK?) Worship Net
K48 nw (MN or IA?) CNN (STV)
K35 nw (MN??) "UEN 9" // to ch. 44
in same direction (either RMSP or WWOR)
K20 wsw (MO,KS,OK,TX?) TEN
```

K67 ssw (MO or AR?) TBN giving Neosho, MO announcements.

Anyone out there have any info on these?

Station total currently hovering around 1600. Trivia Dept.: Worst channels for station totals are ch. 60 with 10 (NSP K60CL is 37 miles away) and ch. 32 also with 10 (closest station is WFLD at 188 mi). Nothing new has been seen on ch. 32 since 11-13-84!

Danny Oglethorpe, P.O. Box 6688, Shreveport, LA 71136-6688

Equipment

JC Penney (RCA) 19" TV; Archer 15-1113B
preamp for UHF, Radio Shack 15-1718A V/U at
25' AGL, RG-6, Channel Master 9510A rotor.

		t 199		1212	1222.5				1000
30	tr	1500	RTEN	10	OK				234
31	tr	0930	KTULt	8	OK				
Sej	pter	nber :	1995						
05	tr	0510	unID	30		VCC;	II W		
		0543	K16BY	16	TX				125
06	Es	1610	unIDs	2		Span.	ish		
12	tr	2325	RTEN	10	OK				234
13	tr	0040	KJTL	18	TX				293
		0735	RCEN	6	TX				229
17	tr	1300	MMOL	4	TX				347
			KENS	5	TX			347	
									22
									6.5

		Opleth	orpe's re	DOM	con	inues			Equipr	m 3 19	17	G	aldstar				WEAY t KTEN	10	WI	23
Do	unny	Ogiein	orpe s re	port	com	ITTAC 5	1.123		1000			10.000					KENS	5		34
17	Es	1430	WMAR	2	MD	1072	1000			4 VCR							KHOL	4	TX	34
			unID	2		CBS	1.000			t input				19	tr	1230	KAFT	13	AR	25
		1007011000	WUND	2	NC	1031	1.00			A) 19" '	TV,	rest	same.			1300	KRBC	9	TX	34
			KDKA	2	PA	945	(0	ct	1995)							1415	RENS	5	TX	34
			WDIVE	- 4	MI		10	Es	2340	unID	2	ş a	"ET"		Es	1440	unID	2		TV7
		1550	WJBK	2	MI	904			2355	WPBTt	2	FL		1		1445	unID	2	2	lexi (
			unIDs	4			1		2400	unID	2		XEW	21	tr	1400	WMAD	23	MS	23
		1610	WGRZ	2	NY	1091	11	Es	0030	unID	2		SS	22	tr	0705	XHAB	7	TA	50
18	tr	0405	WMC	5	TN	285			0110	unID	2		XEW					(No	te i	1)
		0510	WHBQ	13	TN	285			0120	unID	2		85			0725	KGBT	4	TX	4
		0610	WKNO	10	TN	285			0130	unID	4	1	dexi.co			0745	RCEN	6	TX	2
		0615	RCEN	6	TX	229			0145	unID	2		XEQ			0840	unID	11	85	Not
		1510	KAFT	13	AR	274	12	Es	1510	unID	2		SS			0930	WHBQt	13	TN	
		1535	KAIT	8	AR	295			1555	unID	2		XEW			1040	KRIS	6	TX	3
19	tr	0320	WMAO	23	MS	222			1605	unID	4		dexico					(1)	loat	ing
			K27EF	27	LA	97			1625	WCBD	2	SC	805	23	tr	0150	XERV	9		5
			WXVT		MS	171			1635	WPBT	2	FL	939					(No	te i	
		0410	WMAV	18	MS	279	1	tr	2325	KWTX	10	TX	200			0215	KRGV	5		5
21	Es	1815			FL	939				KCEN	6	TX	229			0240	XEAB	7	TA	5
			unID	2		panish				(Flo	ati	ng)				0250	KZTV	10	TX	3
7	tr	0325			OK		13	tr	1228	KRBC	9	TX	348			0255	KENS	5	TX	3
		0730		- 222	TX	229				KTEN	10		234		Es	1555			NL	6
-			KTEN	10		234				KAFT		AR	254.				KDBCt			CBS
9	tr	1610			OK	234			0.000	KESM	5	AR	209			1610	unIDs	5		xic
		0135		10		385	1		1243	ROED	11	NO	288				unID	4		xic
	for the		KENS		TX	347				KTUL	8	OK	288				WILL'S		ote	
									1250	KWTV	9	OK	303			1715	XHBS		SI/	
			KMOL	-	TX	347				KOCO	5	OK	303			2120	unIDs		1000	
		1330	KJTL	18	TX	293			1304	RJTL	18	TX	293			1940	unID			e #
			ROZK		MO	335				RORI	23	OR	288				WPBTL	2		e #
			RDEB	27	MO	335			1325	KSWO	7	OK	309				unID	2	FL	TV7
		1345	KAFT	13	AR	254				KOAME			CBS			2020	unIDs			
		1350	KOLR	10	MO	335				KOLR	10	MO	335			0.24.2	unIDs	1000		
			ROCO	5	OK	303	14		0015		36	TX	277					2		GC-
		1425	KWTV	9	OK	303	2.4	62	0015	KBVO	42	TX	277				WPBT	- 22	FL	9
		1458	ROED	11	OK	288	1			KLRU	18	TX	277	24	LS	0005			FL	9
			KJRH	2	OK	288			0005	KAMU		TX					(ID su			- E
										and a local diversion of the			196			0010			FL	9
oct	obe	er 199	95						0110	RCEN	6	TX	229				"NBC			104
2	tr	1300	unID	20	se	CBS	1					oati	Contraction of the second s			121222	WPTV	- 72	FL	9
		1310	WLPB	27	LA	206				KWTX	10	TX	200.			0035		5		
			unID	19	se				0125	KENS	5	TX	347			0040		2		
		1345	WIMAO	23	MS	222				MMOL	4	тх	347			0045		5	11	2
			WGNOt	26	LA	10.7.77				RTBC	7	тx	277			0050		4		2,5
		1357		32		274			0136	KBTX		TX	194				unIDs	1.000	4 S	s
		1500		44		206							ing)			1235			SC	8
			WNOL	38		274				KABB	29	TX	347			1350			SC	8
					AR	254				KVDA	60	TX	347				for to			3
4	tr	1330	KAFT	13			1		OTEE.	K16BY	16	TX	125			1645	WPBT	2	FL	9:
4	tr				OK	234													FL	71
4	tr	1330 1420	RTEN	10		234			0159	KNVA	54	TX	277				WESE	2		
4	tr	1420	KTEN KRBC	10 9	TX	348			0159			TX TX	277 200				WESE		FL	9.
4	tr	1420 1515	RTEN RRBC ROAML	10 9 7	TX KS	348 CBS			0159 0230	KNVA	54							4	FL	
4	tr	1420 1515 1540	KTEN KRBC ROAMt KOLRt	10 9 7 10	TX KS MO	348 CBS CBS			0159 0230 0245	KNVA KXXX	54 25	TX	200			1825	WFOR	4	FL	
4	tr	1420 1515 1540 1545	KTEN KRBC KOAMt KOLRt KOCO	10 9 7 10 5	TX KS MO OK	348 CBS CBS 303			0159 0230 0245	KNVA KXXV KWRT	54 25 44 11	TX TX	$\frac{200}{200}$	25	Es	1825 0058	WFOR WPTV unID	4 5 2	FL	9: XEW
4	tr	1420 1515 1540 1545 1555	RTEN RRBC ROAMt ROLRt ROCO RWTV	10 9 7 10 5 9	TX KS MO OK	348 CBS CBS 303 303			0159 0230 0245 0258	KNVA KXXV KWRT WLJT	54 25 44 11	TX TX TN TN	$\frac{200}{200}$	25	Es	0058	WFOR WPTV unID	4 5 2 2	FL	9: XEW 108
		1420 1515 1540 1545 1555 1605	KTEN KRBC KOAMt KOLRt KOCO KWTV KSWO	10 9 7 10 5 9 7	TX KS MO OK OK	348 CBS CBS 303 303 309			0159 0230 0245 0258	KNVA KXXV KWKT WLJT WHBQt UnID	54 25 44 11	TX TX TN TN Fox	200 200 381	25	Es	0059 0059	WFOR WPTV unID KGFE CKND2	4 5 2 2 2	FL ND MB	9: XEW 101
		1420 1515 1540 1545 1555 1605 0200	KTEN KRBC KOAMt KOLRt KOCO KWTV KSWO KTEN	10 9 7 10 5 9 7 10	TX KS MO OK OK OK	348 CBS CBS 303 303 309 234			0159 0230 0245 0258 0315	KNVA KXXV KWKT WLJT WHBQt UnID	54 25 44 11 13 34 52	TX TX TN TN Fox LA	200 200 381	25	Es	0059 0059	WFOR WPTV unID KGFE CKND2 unIDs	4 5 2 2 2 2 2	FL ND MB 4,5	93 XEW 103 12
		1420 1515 1540 1545 1555 1605 0200 0535	KTEN KRBC KOAML KOLRL KOCO KWTV KSWO KTEN KAFT	10 9 7 10 5 9 7 10 13	TX KS MO OK OK OK AR	348 CBS CBS 303 303 309 234 254	16	tr	0159 0230 0245 0258 0315 0350	KNVA KXXV KWRT WLJT WHBQt unID K52?	54 25 44 11 13 34 52	TX TX TN TN Fox LA	200 200 381 ; wsw Z-485			0058 0059 0120 0145	WFOR WPTV UNID KGFE CKND2 UNIDS KXMA	4 5 2 2 2 2 2 2	FL ND MB 4,5 ND	9: XEW 108 12 <sup>-</sup> 111
	tr	1420 1515 1540 1545 1605 0200 0535 0540	KTEN KRBC KOAMt KOLRt KOCO KWTV KSWO KTEN KAFT KOLR	10 9 7 10 5 9 7 10 13 10	TX KS MO OK OK OK AR MO	348 CBS CBS 303 303 234 254 335	16		0159 0230 0245 0258 0315 0350 1440	KNVA KXXV KWRT WLJT WHBQt unID K52? KTEN	54 25 44 11 13 34 52 10	TX TX TN TN Fox LA (WNT OK	200 200 381 ; wsw z-485 234	25	tr	0058 0059 0120 0145 1235	WFOR WPTV unID KGFE CKND2 unIDs KXMA WLPB	4 5 2 2 2 2 2 2 2 2 2 7	FL ND MB 4,5 ND LA	9: XEW 10: 12: 11: 20
	tr	1420 1515 1540 1545 1605 0200 0535 0540 0555	KTEN RRBC ROAML KOLRL KOCO KWTV RSWO KTEN KAFT ROLR ROZR	10 9 7 10 5 9 7 10 13 10 21	TX KS MO OK OK OK AR MO MO	348 CBS CBS 303 309 234 254 335 335	16		0159 0230 0245 0258 0315 0350 1440 1505	KNVA KXXV KWRT WLJT WHBQt unID K52? KTEN KRSCt	54 25 44 11 34 52 10 35	TX TN TN Fox LA (WNT OK	200 200 381 ; wsw Z-485 234 Cope"	25	tr	0058 0059 0120 0145 1235	WFOR WPTV unID KGFE CRND2 unIDs KXMA WLPB KUTV	4 5 2 2 2 2 2 2 2 2 2 2 2 2 2 2 2 2 2 2	FL ND MB 4,5 ND LA UT	9: XEW 10: 12: 11: 20
	tr	1420 1515 1540 1545 1555 1605 0200 0535 0540 0555	KTEN KRBC KOAML KOLRL KOCO KWTV KSWO KTEN KAFT KOLR KOZK KDEB	10 9 7 10 5 9 7 10 13 10 21 27	TX KS MO OK OK OK OK AR MO MO	348 CBS CBS 303 309 234 254 335 335	16		0159 0230 0245 0258 0315 0350 1440 1505 1510	KNVA KXXV KWRT WLJT WHBQt UNID K52? KTEN KRSCt WMAO	54 25 44 11 13 34 52 10 35 23	TX TN TN Fox LA WNT OK OK MS	200 200 381 ; wsw 2-48) 234 Cope" 222	25	tr	0058 0059 0120 0145 1235 1450	WFOR WPTV unID KGFE CRND2 unIDs KXMA WLPB KUTV (now	4 5 2 2 2 2 2 2 2 2 2 2 2 2 2 2 2 2 2 2	FL ND MB 4,5 ND LA UT	9: XEW 109 12 <sup>-</sup> 111 20 110
5	tr	1420 1515 1540 1545 1555 1605 0200 0535 0540 0555 0628	KTEN KRBC KOAML KOLRL KOLRL KSWO KTEN KAFT KOLR KOLR KOZK KDEB UNID	10 9 7 10 5 9 7 10 13 10 21 27 8	TX KS MO OK OK OK OK AR MO MO	348 CBS 303 303 234 254 335 335 335	16		0159 0230 0245 0258 0315 0350 1440 1505 1510 1515	KNVA KXXV KWRT WLJT WHBQt unID K52? KTEN KRSCt WMAO WLPB	54 25 44 11 13 34 52 10 35 23 27	TX TN TN Fox LA WNT OK OK MS LA	200 200 381 ; wsw 2-48) 234 Cope" 222 206	25	tr Zs	0058 0059 0120 0145 1235 1450	WFOR WPTV unID KGFE CKND2 unIDs KXMA WLPB KUTV (now KTVX	4 5 2 2 2 2 2 2 2 2 2 2 2 2 2 2 2 2 2 2	FL ND 4,5 ND LA UT ) UT	9: XEW 108 12 <sup>-</sup> 111 20 116
5	tr	1420 1515 1540 1545 1555 1605 0200 0535 0540 0555 0628	KTEN KRBC KOAML KOLRL KOCO KWTV KSWO KTEN KAFT KOLR KOZK KDEB	10 9 7 10 5 9 7 10 13 10 21 27 8	TX KS MO OK OK OK OK AR MO MO	348 CBS 303 303 234 254 335 335 335	16		0159 0230 0245 0315 0350 1440 1505 1510 1515 1550	RNVA RXXV RWKT WLJT WHBQt unID K52? RTEN KRSCt WMAO WLPB RTLC	54 25 44 11 34 52 10 35 23 27 43	TX TN TN Fox LA OK OK MS LA OR	200 200 381 2, wsw 2-485 234 Cope" 222 206 303	25	tr Es	0058 0059 0120 0145 1235 1450	WFOR WPTV unID KGFE CRND2 unIDs KXMA WLPB KUTV (now KTVX KSL	4 5 2 2 2 2 2 2 2 2 2 2 2 2 2 2 2 2 2 2	FL ND 4,5 ND LA UT UT	9: XEW 108 12 <sup>-</sup> 111 20 116
5	tr	1420 1515 1540 1545 1555 1605 0200 0535 0540 0555 0628 1435	KTEN KRBC KOAML KOLRL KOCO KWTV KSWO KTEN KAFN KOLT KOZK KOEB UNID WLPB	10 9 7 10 5 9 7 10 13 10 21 27 8 27	TX KS MO OK OK OK AR MO MO LA	348 CBS CBS 303 303 309 234 254 335 335 335 206	16		0159 0230 0245 0315 0350 1440 1505 1510 1515 1550 1610	KNVA KXXV KWKT WLJT WHBQt unID K52? KTEN KRSCt WMAO WLPB KTLC KTBO	54 25 44 11 13 34 52 10 35 23 27 43 14	TX TN TN Fox LA WNT OR OR MS LA OR OR	200 200 381 2-48) 234 Cope" 222 206 303 303	25	tr Es	0058 0059 0120 0145 1235 1450	WFOR WPTV unID KGFE CKND2 unIDs KXMA WLPB KUTV (now KTVX KSL KREXt	4 5 2 2 2 2 2 2 2 2 2 2 2 2 2 2 2 2 2 2	FL ND 4,5 ND LA UT UT CO	9: XEW 108 12 <sup>-</sup> 111 20 116
5	tr	1420 1515 1540 1545 1555 1605 0200 0535 0540 0555 0628 1435	KTEN KRBC KOAML KOLRL KOLRL KSWO KTEN KAFT KOLR KOLR KOZK KDEB UNID	10 9 7 10 5 9 7 10 13 10 21 27 8 27	TX KS MO OK OK OK AR MO MO LA	348 CBS CBS 303 303 309 234 254 335 335 335 206			0159 0230 0245 0258 0315 0350 1440 1505 1510 1515 1550 1610	KNVA KXXV KWKT WLJT WHBQt UNID K52? KTEN KRSCt WMAO KTLC KTEO K42DA1	54 25 44 11 13 34 52 10 35 23 27 43 14 42	TX TN TN Fox LA WNT OR OR MS LA OR OR TX	200 200 381 ; wsw 2-48) 234 206 303 303 303 TBN	25	tr Es	0058 0059 0120 0145 1235 1450 1455 1500	WFOR WPTV unID KGFE CRND2 unIDs KXMA WLPS KUTV (now KTVX KSL KREXt (Note	4 5 2 2 2 2 2 2 2 2 2 2 2 2 2 2 2 2 2 2	FL ND 4,5 ND LA UT UT CO	9: XEW 10: 12: 11: 11: 11: 11: 11:
5 9 RC	tr tr	1420 1515 1540 1545 1555 1605 0200 0535 0540 0555 0628 1435 SK w	KTEN KRBC KOAML KOLRL KOCO KWTV KSWO KTEN KAFN KOLT KOZK KOEB UNID WLPB	10 9 7 10 5 9 7 10 13 10 21 27 8 27	TX KS MO OK OK OK OK OK AR MO MO LA	348 CBS CBS 303 309 234 254 335 335 335 206		tr	0159 0230 0245 0258 0315 0350 1440 1505 1510 1515 1550 1610 1250	KNVA KXXV KWKT WLJT WHBQt unID K52? KTEN KRSCt WMAO WLPB KTLC KTBO	54 25 44 11 13 34 52 10 35 23 27 43 14 42 10	TX TX TN TN Fox LA (WNT OK OK CK TX OK	200 200 381 2-48) 234 Cope" 222 206 303 303	25	tr Es	0058 0059 0120 0145 1235 1450 1455 1500	WFOR WPTV unID KGFE CKND2 unIDs KXMA WLPB KUTV (now KTVX KSL KREXt	4 5 2 2 2 2 2 2 2 2 2 2 2 2 2 2 2 2 2 2	FL ND 4,5 ND LA UT UT CO CO	108 127 111 20 116

		Onlath	orpe's rej	THE PARTY	conti	and a			nent:	HC and	2"	128	
24	unny		RSGIt							"Sentry			
			KVVU		NV	1238				8A, 8-b			
			KNAZ		AZ	1045	1.1.1.5.5			labs U			amp
			WUND		NC	1031	(U	HF)	, rabbi	it ears f	or V	HF.	
			WUNC		NC	875	OC	tob	er 19	95			CSI
			KWGN		CO	806	22	tr	2323	WBUY	40	MS	305
			KDKA		PA	945	1000		2332	WAFF	48	AL	400
			WFMX		NC	838			2339	WBES		FL	550
			WCBDt			1000	28	tr	0011	WVEU	69	GA	455
	tr		RTEN			234	20140			W43BF			265
26			KFSM		AR	209				(Colu	mbu	s WTV	A-9)
			WHBQ		TN	285			0034	WGNX			455
			WINNO		TN	285						e #1	
		1940			TN	285			0045			MS	260
				11		381						n.e.	TEN
			WSMV		TN	475						e #2	
			WCBI		MS	319			0105	W23BC			135
									0100			e #3	4.44
		2215	WABG		MS	222			0120	K67?7			70
		112122	(flo			124320			0130				
			WMAO			222						WNTZ	
28	tr	0045	WMAV		MS	279			0147	WLMT			325
				MMP								0" ID	
			WGBC		MS	296					24		325
			WTVA		MS	319				WMGT			470
				44		206			0258	WPBA			455
		0215	WLPB	27	LA	206				WATL			455
		0225	WMAW	14	MS	296			0305	W41BN	41	AL	340
			o/KA	RD									
		0255	K47DW	47	LA	108	No	tes:					
		(1	WNTZ-4	8 ; 1	rv #	300!)	- 29°'''			or loog	VA.	(CDI	
		0301	WTOK	11	MS	296				er local			
		0325	WLOX	13	MS	319				d be Co		bus or	
			o/K	LTM			Gre	enac	la, MS	or bo	th!		
		0340	WMAH			319	3.	Jack	son J	lackson	Sta	te	
			//WM	PN			Un	iver	sity hi	llboard.			
		0415	WDAM		MS	319			,				
28	tr			49	LA	274		111	- 11			NT	naness
			WNOLL	38	LA					an oper			
29	Es		KDKA		PA	945				ot some			ches
			10101	~	***		con	iside	ering I	haven't	got	my	
										et! (Jus			nv.
	tes												
1.	ID	color b	ars. La	ter,	the a	ill-				Even th	10.00		10.00
nig	ht E	CO no	wscast.	wh	ich h	ad				two mi			
			st in mo				pre	viou	is loca	tion, I 1	otio	ce som	1e
			s seen h		s par	n on	diff	erer	ices w	hich ap	pear	to be	in
						22				or exan			
2. ł	lard	to te	l which	dire	ectio	n this	1.1.1.1.1.1.1.1.1.1.1.1.1.1.1.1.1.1.1.1.		2056		1.000		
Spa	inis	n statio	on was (	com	ing f	rom				bad fror			67
bec	aus	e KHC	U was	in c	ontre	ol of				3 I use		· /	
			The null				Sta	tion	s like	WMAL	-17	Bude	and
					ui ai	1010	mo	st N	ew Or	leans st	atio	ns cor	ne ir
		as sou								m prob			
3.	In u	ntil 10	AM C	DT.									
4	An	ews up	date re	ad.	'Info	7	-			on Id			
			L." I'll				put	up	much	of an ar	iten	na setu	qL
				aute-	1.563.13	ando	righ	nt no	wpr	obably	iust	in the	
	ut t						atti			00000.#V	1000		
		iy of 2	(HY-3.	ID:	"XI	HY	atti	1. A					
TV	.81						-				_		_
5	ID .	with th	ree cha	nnel	s list	ed in	Do	ug S	mith,	13885	DId	Clarks	ville
					5 1151	in u.		0 T 100		t View.			
21115	111 \$	quares	at bott	om.			809		enoull			~ 1 4 11	
							009	0					
_		201012											
leff	Kr	15769	5024 S	Br	axto	'n		I ca	n ID I	ernand	o G	arcia's	

Baton Rouge, LA 70817

my local WKRN-2; that's their slogan & waste hotline phone number. (his rundown of area stations is MUCH appreciated! May also have to send some email reports to XEFB during the next skip season.

Regarding your, Dennis Smith's, and Frank Aden's comments about other services getting part of VHF when (if) VHF-TV is eliminated.

Hard to say. I think existing radio broadcasters would fight the opening of new FM broadcast spectrum in these bands. They're already fighting the possibility of digital radio schemes that would equalize the coverage of all stations, and ones that would create new stations. I suspect the ARRL would attempt to land a 4meter band to correspond with that available in the U.K. (roughly 70.1-70.5MHz) There's already an attempt to land a small amateur band near 40.7MHz, which I think stands some chance of success.

But two-way radio, telephone, and cable interests are the groups with the political clout these days Broadcasters and amateurs will find the going much tougher

Victor R. Frank, 12450 Skyline Blvd. Woodside, CA 94062-4541

Monitored a radio amateur TV station in the 430-450 MHz band from a field site near Volta, CA (Merced Co.) on October 3 at 0225 UTC. It was WB7UGZ, he was switching between a few screens, one of which said Valley Vision.

Assuming the station is at the call book address, it is Winton, CA a distance of only 24 miles or so.

This month's column is the first I have composed with WordStar for Windows 2.0. It may take me a while to get used to it. 25



Danny Buntin 1312 N. Skyline Stillwater, OK 74075

DEADLINE: 14th

SOUTHERN FM DX is for reporters from: AL, AR, AZ, CA, CO, DE, DC, FL, GA, HI, KS, KY, LA, MD, MO, MS, NM, NV, OK, SC, TN, TX, UT, & WV. DO REPORT !!

### \*\*Dixer HAULS IN ES AND TR BOTH AT ONCE\*\*

Keith D. Pugh, 227 Martin St. New Hope, 1	AL	35760	
Equipt.: McIntosh MR-78, Probe 9, Arches	r 18	db amp, Mileage: Fred Nordquist DX printe	out
8/10 ex-gw		10/10 tr	
1409 WAWL 91.5 TN Red Bank, ex		2126 WKXI 107.5 MS Magee, Kixy FM	267
Signal Mtn., "Chattanooga's 91 Rock"	181	10/10 tr 2126 WKXI 107.5 MS Magee, Kixy FM 2131 KHOM 104.1 LA Houma, "Mix 104.1"	424
0/1/ LIS		10/19 FFS	
1013 KPBQ 101.3 AR Pine Bluff, lcl, ads	321	1142 WTGA 101.1 GA Thomaston, "Fun 101, k	<i>i</i>
Fe (epottu)		or tox lol WENTL and OF 2	193
2040 WXTK 94.9 MA W. Yarmouth 10	006	1156 WBUB 107.5 SC St. George, ads	347
2059 WBOS 92.9 MA Brookline 9	988	1204 WROQ 101.1 SC Anderson	213
LS (sporty), 2040 WXTK 94.9 MA W. Yarmouth 10 2059 WBOS 92.9 MA Brookline 9 2101 unID 94.3 #432-9433, p, "Rock 94" <u>8/25 gw</u> (new to air)		1253 KPBQ 101.3 AR Pine Bluff	321
8/25 gw(new to air)		10/23 Es (mixed w/trop)	
2048 WJIA 88.5 AL Guntersville, g, \$	14	10/23 ES (m13Red W/(TOP) 1000 XHQC 93.5 CL Saltillo (Es) 1029 KHCE 105.7 TX Houston (tr) 1030 KTEZ 107.5 TX L. Jackson (tr) 1032 KRVV 100.1 LA Bastrop. tr	1077
2303 WIJB 91.3 AL Oxford, g, \$	71	1029 KHCB 105.7 TX Houston (tr)	619
<u>9/8 trs</u>		1030 KTBZ 107.5 TX L. Jackson (tr)	653
9/0 CFS 1402 WYYU 104.5 GA Dalton, r,"U-104", \$ 9/14 trs	83	1032 KRVV 100.1 LA Bastrop, tr	
<u>9/14 trs</u>	12.125	1042 KHOM 104.1 LA Houma, tr	424
1000 WASZ 95.5 AL Ashland, ex-95.3	93	1043 XHITS103.7 NL Monterrey (Es) 1047 <u>KKMY</u> 104.5 TX Orange(tr),ID	1033
9/18 trs		1047 KKMY 104.5 TX Orange(tr), ID	530
0951 WOOX 99.9 IL Harrisburg, "Z-100" 2	252	1048 XHPAG105.3 NL Mont. (Es) "Papagayos I	14
0952 KWCK 99.9 AR Search "Quick 99"		1051 XHMN 107.7 NL Mont. (Es) "\$ VIDA"	-
<u>9/19 tr</u>		1053 KQQK 106.5 TX Galveston, (tr) ID	611
1020 KJEZ 95.5 MO Poplar Bluff, o, ID	2/2	1102 XHMG 102.9 NL Monterrey (Es)	
1028 KFIN 107.9 AR Jonesboro, "K-Fine"	259	1115 unID 102.7 rL, SS, "R. Exitos" (Es)	
1030 KIXR 101.3 MD Springfield, ID	428	1117 unD 103.5 L, SS (Es) 1123 unID 92.3 S, "Super Noventa Dos" (Es Es f/out 1138	
1040 KWCK 99.9 AK Searcy	306	1123 unID 92.3 S, "Super Noventa Dos" (Es	5)
1042 KEZS 102.9 MD Cape Girardeau	260	Es f/out 1138	
1043 KDE2 100.5 AR JONESDOTO, "2-100", ac	252		
1101 WCT2 106 7 MC Vicksburg	303	1402 KBrC 93.5 AR FORTEST CITY	251
1101 WS12 100.7 MS VICKSDUrg	306	2023 W294AD TO6.7 TN Pulaski, WAYM 88.7	
1110 KWOG 103.3 AK MLII. VIEW	359	Nashville XIII	58
1/13 KONO 99.5 MO HOUSLON, 1D 3	300		259
2353 WDOV 06 7 VA Martineville TD	anc	2356 WQIL 101.3 GA Chauncey, g\$, ID	256
9/23 tr	390	10/20 LT	4.7.7
0000 WEDG 01 2 NC Franklin ny TD 1	177	1030 WRAS 88.5 GA Atlanta, o/WJIA	127
0122 WET 89 3 CC Creenwille	220	1033 WSIR 94.1 GA Smyrna, O/WLUU	247
10/5 tr	669	1037 WBUB 107.5 SC St. George, Bubba 107	347
1043 K7LF 93 1 AP Bateguille	200	1043 WLID 100.9 GA LYONS, K, DI	285
1055 KOLL 94 9 AD Marmollo	240	1030 WRAS 88.5 GA Atlanta, o/WJIA 1033 WSTR 94.1 GA Smyrna, o/WJUU 1037 WBUB 107.5 SC St. George, Bubba 107 1043 WLYU 100.9 GA Lyons, k, DI 1058 WKXC 99.5 SC Aiken, "Kix 99" 1114 WYOK 104.9 MS Moss Point, s,"K104.9" 1124 FWZMP 95.1 MS Marion, o/WNDA	270
1102 WULK 92 9 KV Levington	265	1114 WION 104.9 M5 MD55 POINT, 5, K104.9	105
10/9 tr	205	1124 WZKS 104.1 MS Union, s, "Kiss FM"	212
1046 summer that a set of the			
"The Buzz", very strong	0.0.0	1006 WNCO 101 3 OH Ashland "a message fro	am:
2008 WAJV 98.9 MS Brooksvile, g. TD\$		your friends at WNCO"	AL63. C
2011 KGCB 105.7 TX Houston 6	619	trs	
2018 KEXX 97.9 TX Houston, "the Box"		1243 WAGX 101.3 OH Manchester, TD	326
2026 KRBE 104.1 TX Houston		1323 WTHO 101.3 KY Shelbyville, promo	263
2032 KILT 100.3 TX Houston		10/29 trs	200
2037 KQID 93.1 LA Alexandria 4	416	1833 WEEN 102.7 OH Cincinnati	332
2048 KIKK 95.7 TX Houston, "Kick 95-7"		1841 WMJL 102.7 KY Marion, ID	215
2054 KKBO 92.9 TX Pasadena 6	515	ms (25 sec. burst)	2.3
2109 KKRW 92.7 TX Houston, "Arrow 93.7"	2015	10/28 ms 1006 WNCO 101.3 OH Ashland, "a message fro your friends at WNCO" trs 1243 WAGX 101.3 OH Manchester, ID 1323 WTHO 101.3 KY Shelbyville, promo 10/29 trs 1833 WEEN 102.7 OH Cincinnati 1841 WHIL 102.7 KY Marion, ID ms (25 sec. burst) 1937 WCPZ 102.7 OH Sandusky, ID 2038 KQEGt102.7 MN LA Crescent	519
2138 WWEE 107.3 TN Spencer, r, "107.3-Big	a l	2038 KQEGt102.7 MN LA Crescent	10. T
E Radio", \$	99		
Oddi umum oo n mu u unoo mu		10/30 ms	
ID, \$		1332 KTIG 102.7 MN Pequot Lades, "KTIG"	932
2206 WEKX 102.7 TN Jelico, o, ID 1	192	1732 WCPZ 102.7 OH Sandusky, "WCPZ rocks"	
2231 WWOG 90.9 TN Cookeville, g. ID 1	123	trs	
10/10 tr		10/30 ms 1332 <u>KTIG</u> 102.7 MN Pequot Lades, "KTIG" 1732 WCPZ 102.7 OH Sandusky, "WCPZ rocks" <u>trs</u> 2241 KFIN 107.9 AR Jonesboro, "K-fine"	259
26, WWYC 100,1 KY Winchester	653	Construction and the second	
26, WWYC 100,1 KY Winchester 2	268	comments begin next page	
LV	n berefet	~~~~~~~~~~~~~~~~~~~~~~~~~~~~~~~~~~~~~	

SOUTHERN FM DX

Pugh cont.

DECEMBER 1995

Trop finally made a nice showing late Sept. into Oct. for a change. 10/23 was really strange with Es and long haul tr mixing in together. The Houston area tr was fairly strong...then I heard the Monterrey on 103.7 just cutting into semi-local WQEN...at that time it was hard to tell what mode I was getting. Later, XHPAG 105.3 was in, very weak at first, and acting very tropish...but suddenly the meter began to climb and fall, therefore dashing my hope for 1000+ mile tr. No doubt it was Es. I suspect the "R. Exitos" 102.7 unID to be XEHL Guadalajara...anyone?

### \*\*\*\*\*\*\*\*\*\*\*\*

--"Electric Technology is forcing us to reconsider and reevaluate practically every thought, very action and every institution formerly taken for granted. Everything is changing...dramatically."--Marshall McLuhan around 25 years ago. It is still a very relevant quote to dwell upon today. DB

### Jim Thomas, 749 S. Lemay, suite A3-355, Fort Collins, CO 80524-3251

Finally, here is my July report. The 5th seemed most notable for E-skip, as the stations kept coming for about  $2\frac{1}{2}$  hours. Looking at other reports in October VUD, doesn't seem many DXers had much reception on the 5th. Time for DX seems to have been at a premium. Have been doing overtime on the day job and running own graphics company, with is coming along. Finally figured out how to run the TX-9500 through soundblaster program in computer. So-tadah!, DX is right there while I'm working on graphics projects. Hope to get caught up with reports next month. 73!  $\frac{7/9 \text{ Es}}{1023 \text{ WPAPE}} = 88.1 \text{ NC Hickory}$  TD

2023 WPAR 88.1 NC Hickory, ID 0930 KLTB 104.3 ID Boise, "Now playing at 2100 WMBW 88.9 TN Chatanooga, ID Boise State Pavillion" 7/5 Es 7/17 Es 1735 KAWC 88.9 AZ Yuma, nx, wx 1841 WCVZ 92.7 OH South Zanesville, g 1738 XHMMF 92.3 BN Mexicali 1850 WKYE 95.5 PA Johnstown, downtown 1744 KWST 94.5 CA Brawley, jingle 1900 WHM- 98.1 The power of christian radio 1747 KBZT 94.9 CA San Diego, K Best 95 HELP! 1754 KIFM 98.1 CA San Diego, Jazz FM 98 7/18 tr 1804 KGBA 100.1 CA Holtville-El Centro ID 2300 KPRD 89.1 KS Hays, ID 1812 KFMB 100.7 CA San Diego 7/19 Es 1816 KYJT 100.9 AZ Yuma 1735 WZBO 94.1 AL Carrollton, "Tuscalcosa's 1820 KIOZ 102.1 CA Oceanside-San Diego, oldies station" Rock 102 1745 WJIZ 96.3 GA Albany 1824 KXVG 103.3 BN Mexicali 1749 WTXT 98.1 GA Fayette, WTXT jingle 1825 KMKX 103.7 CA San Diego, DI 1752 WISK 98.7 GA Americus, WISK jingle 1832 XHBA 104.1 BN Mexicali 1755 WBAM 98.9 AL Montgomery, 1cl. ads 1833 XHLTN104.5 BN Tijuana 7/19 Es 1759 WOBE 100.3 GA Tifton-Albany, k 1835 XHMC 104.9 BN Mexicali 1836 KCBQ 105.3 CA San Diego 1811 WLWI 92.3 AL Montgomery, k 1840 KSDS 88.3 CA San Diego, Jazz 88, ID 1815 WULA 92.7 AL Eufaula, ID 1843 KPBS 89.5 CA San Diego 1838 unID 93.7 "The Hot Touch 93.7" HELP! 1852 KCLB 93.7 CA Coachella, area ads 1844 WJXB 97.5 TN Knoxville, B97.5 1853 KFSD 94.1 CA San Diego, ID 1850 WWXM 97.7 SC Georgetown, Mix 97.7 1854 KKOS 95.9 CA Carlsbad, ID 7/23 tr 1857 KPSI 100.5 CA Palm Springs, the Desert 1115 KIQK 104.1 SD Rapid City, loc. ad Power 7/25 Es 1921 KLON 88.1 CA Long Beach, ID 2012 unID 94.5 ?? o,"Three W-E" 1929 KFJC 89.7 CA Los Altos, ID 2017 WONE 97.5 OH Akron, "W-one" 1953 ???? 97.5 CA Lancaster?, Lancaster ads 2032 WBZX 99.7 OH Columbus ads 2007 KCLU 88.3 CA Thousand Oaks, ID, 2040 CIMX 88.7 ON Windsor, 89-X "Ventura Talk" 2053 WCPE 89.7 NC Raleigh, gave address 7/8 Es 2100 WKSU 89.7 OH Kent, repeated calls 1739 CBF-8 88.1 PO Trois Riviers, FF several times 2104 CBE 89.9 ON Windsor, CBC nx

Just commenting (or filling in white space) from the SFM editor...On 10/23 at 5pm, T listened in as religious right WAFR of Tupelo, MS celebrated the switching on of its 100th station for its translator network. The milestone was accomplished in 2½ years. WAFR chief Don Wildmon hopes 200 more translators will come on during the next 2½ years with the eventual goal for 500 spread through all 50 states. The station's remote studio in Washington, DC helps et across to listeners what the Wildmon political conservative point of view is all about, especially when a congressman drops in for an interview. As the future goes on with these religious FM translator networks quickly growing, I wouldn't be surprised, if DXers will be more upset over getting a vacant DX channel ruined then over the far right viewpoints some of these organizations so dearly want to get over to the people out there in radio land. Fortunately, for metro DXers, WAFR is mainly concentrating on small towns. Until next month, 73.

# NORTHERN FM · DX

GREG CONIGLIO 5100 GLENWOOD DRIVE WILLIAMSVILLE, NEW YORK 14221

e-mail: coniglio@geog.buffalo.edu For DNets in, MA, NH VT, CT, MA, RL NY, PA, NJ, OH, MI, IN, IL, WI, MN, IA, NE, SD, ND, MT, WY, ID, WA, OR, AK, Canada DECEMBER 1995 DEADLINE: Che 5th December 1995 months from postmark haddu holidays! MICHAEL LAROQUE - 38 STEED CRESCENT - DARTMOUTH, NOVA SCOTIA B2W 3Y8 DX FROM BARRIE, ONTARIC JULY 21 ES (1850-2155) JULY 1995 DX 2035 KAMU 90.9 TX College Station 1300 3 ES - only 3 min. 2050 KVRT 1450 90.7 TX Victoria. c (new) 1210 unID 91.7 with religion 90.9 TX Dallas.g 2038 KCBI 1200 5 ES (1940-2222) ?? WINK 96.9 FL Ft Myers 1220 1940 KEZO 92.3 NE Omaha, r 900 22 WSFP 90.1 FL Ft.Myers 1220 90.1 SD Porcupine, f 1950 KILI 1120 1840 WNLE 91.7 FL Fernadina Bch 950 1950 KZEN 100.3 NE Central City 960 1845 WAYG 891 FL Sarasota 1180 1952 KXEZ 93.7 KS Salina 1000 1855 WGUF 98.9 FL Marco Smooth Jazz The 1956 KWYR 93.7 SD Winner 1020 Gulf\* (This is you unID, Mike!-gc) 20?? KTMO 98.9 MO Kennett 770 1900 WEDR 99.1 FL Miami 1280 20?? KZKX 96.9 NE Seward 915 ?? KTSU 90.9 TX Houston 1325 825 22 20?? KNIM 99.3 MO Maryville KSWP 90.9 TX Luftkin, r 2100 KXNE 89.3 NE Norfolk 845 (ment. Nacagdoches County Christians) 21?? KNEN 94.7 NE Norfolk 845 22 ES (1945-1955) 21?? KHNE 89.1 NE Hastings 985 1755 WXEL 90.7 FL W.Palm Beach 1200 21?? KUCV 90.9 NE Lincoln 900 ?? WRTO 98.3 FL Goulds 1290 1030 2040 unID 2200 KHCC 90.1 KS Hutchinson 90.5 CBC Mono 2200 KHCT 90.9 KS Great Bend 985 2040 unID 88.7 CBC Mono, both English 22?? KPNE 91.7 NE North Platte 1090 ?? WPIO 89.3 FL Titusville, g 11 ES (1930-2010) 25 ES & TR 1940 KHAZ 99.5 KS Hays 1065 1910 unIDs 89.3, 90.7, 91.9 (2) 1930 KZNA 90.5 KS Hill City 1065 27 WSOR 90.9 FL Naples.g 2000 KATR 98.3 CO Wray 1195 1920 unID 96.9 ment Liverpool 2005 KCMI 96.9 NE Terrytown records and Ozark Civic Center (mentioned ad for Gering, Neb.) 1210 2155 WZLE 104.9 OH Lorain, g 230 18 ES 2211 WKBN 98.9 OH Youngstown 240 1915 KUHF 88.7 TX Houston, c 1325 2219 WBEE 92.5 NY Rochester, k 140 1920 KZMZ 96.9 LA Alexandria 1130 2226 WCLV 95.5 OH Cleveland, c 237 1923 KODA 99.1 TX Houston 1325 2239 WNIR 100.1 OH Kent, t 240 1925 KSBJ 89.3 TX Humble 1310 30 ES & SUPER TR 1930 KAFX 95.5 TX Diboll 1700 WPSB 90.1 PA Kane.c 200 2010 KBHT 93.5 TX Crockett 1815 WAYG 89.1 FL Sarasota g 1200 2012 KILT 100.3 TX Houston 1325 ?? unIDs 89.3, 90.1, 91.9 22 KXKC 99.1 LA Nre Iberia 1190 2115 WLXT 96.3 MI Petoskey 260 22 KRTK 97.1 TX Cleveland, mono c 2212 WHYT 96.3 MI Detroit 225 22 KLVV 88.7 OK Ponca City, r 2240 WAIR 92.5 MI Atlanta 240 2040 WNGC 95.5 GA Athens, k 750 2245 WFMK 97.5 MI East Lansing 275 2045 KKBQ 92.9 TX Pasadena, k 1325 2249 CBON5101.7 ON Eliot Lake 200 22 KNCT 91.3 TX Killeen, b 1325 2251 CBON21 104.9 ON Gogama 260 19 ES (1848-1923) 35 min. 22?? WJRZ 100.1 NJ Manahawkin 430 1848 KUHF 88.7 TX Houston, c 1325 NEW STATE 1900 KPAC 88.3 TX San Antonio 1475 1904 KSTX 89.1 TX San Antonio 1920 KVTT 91.7 TX Dallas, g 1200 1917 KYFS 90.9 TX San Antonio, g 1475 1916 KRTUt 91.7 TX San Antonio, c 28

57.0	nuig	CIN	J	AU DX						december 1	99.
				Mike Laroque	's r	epo	rt con	tinu	es		
JULY	31 SUP	ERTR				JULY	18 TR	111			
	CBCS	99.9		Sudbury, c	160	2005	WCLV	95.5	OH	Cleveland, c	23
0020	CBON	98.1	ON	Sudbury, c	160	2023	WCEN	94.5	MI	Mt Pleasant, k	
0025	CJMV	102.7	PQ	Val D'Or, d	275	2027	WVIN	98.3	NY	Bath	
0032	WBEE	92.5	NY	Rochester, k	140	2039	WTTF	103.7	OH	Tiffin	
0052	WVPS	107.9	VT	Burlington, c	340	2218	WFRO	99.1	OH	Fremont	
0100	WNMU	90.1	MI	Marquette, c	427	2236	WPOS	102.3	OH	Holland, g	
0130	WBCT	93.7	MI	Grand Rapids, k	320	2246	WWW	1105.5	OH	Sylvania, o	
0230	WCRZ	107.9	MI	Flint	210	7777	unID	99.3		ment Q 106.5, k	
	WWSE		NY	Jamestown	160	20 SL	JPER TH	7			
	WODJ		MI	Greenville	300	2045	WBCT	93.7	MI	Grand Rapids, k	32
	WCSG	91.3	MI		320	122220022	WRHN		WI		50
	WUOM			Ann Arbor	270		WIAA	88.7	M	Interlochen, c	30
	WFUM	91.1		Flint	210		WPNE	89.3		Green Bay, c	40
	CHIK	98.9	PQ	Quebec City	450		WMYX	99.1		Milwaukee, m	42
2077	CBF1	104.3		Trois-Rivières	375	2151				Grayling, k	2.00
	CHEY	94.7		Trois-Rivières	375		WHAD	90.7		Delafield	44
	CJLA	104.9		Lachute	0/0		WSHN			Fremont, k	31
					240		WSJY	107.3		Ft.Atkinson, m	47
10.00	WNIR	100.1		Kent							63
	WSWR			Shelby	295	2232	KROC	106.9		Rochester,	0.3
	CKMF	94.3		Montréal	307					catch!-gc)	
	CKOI	96.9		Verdun	307	2258	the second s	100.7		lowa City, r	62
	CITE	107.3		Montréal	307		KEEZ	99.1	MN	Mankato, Z99, m	70
	CITE1	102.7	PQ		380		WKLZ	98.9	MI		26
2227	CIRO	99.7	PQ	St-Georges-de-Beauce	430	2328		103.7		Wauwatosa, e.	42
2233	CBF	100.7	PQ	Montréal	307	0040	WMB1	90.1	1L	Chicago, g	43
2248	WWRX	103.7	RI	Westerley	450	0200	KUNI	90.9	IN	Cedar Falls, echoes	65
2337	WOKN	99.5	NY	Southport		0214	WONU	89.7	IL	Kankakee.g	47
2347	CKTF	104.1	PQ	Gatineau	210	0300	WJCH	91.9	IL	Joliet, g	47
AUG	JST 199	5 DX				0307	WODJ	107.3	MI	Greenville, o	29
4 ES		disclining				0324	WBNI	89.1	IN	Fort Wayne, c	36
	2135 un	IDs 90	7.88	7 89 1		0442		90.1		Ames, NEW STATE	72
	WNIR		- <u>6 1 1 1</u>		240		(Nice ca	atch Mi	_		
	WKBN			Youngstown	240	22	unID	99.3		classical	
	JPER TH		0.1	. ourigute the		04??		99.7	WI	Sturgeon Bay	39
	WSHN		M	Fremont, West		1	WVCX	98.9		Tomah. g	53
0130	Michiga			rienon, west		1.000		100.3	WI	Rhinelander, rm (Au)	50
0047				Occardo		1000	WMYX	99.1		Milwaukee, AU	44
	WCLS		MI	Oscoda		10203-0224			441	Minwaukee, AU	-
	CBON		ON	Eliot Lake, c	400		JPER TR		14.0	Martine Area and The	
	WMYX		WI	Conception and a second second second	420	1.2.2.2.2.2.2.2.2.2.2.2.2.2.2.2.2.2.2.2	WMYX	99.1		Milwaukee now Tr	44
	WCRZ		MI	Flint		0210	KFUO	99.1		Clayton, tropo weak	
	WFYC			Alma		2222	a new t				68
	WODJ			Greenville			WFMK	99.1		E.Lansing, rm	27
	WSAQ			Port Huron	170	0210	WIAA	88.7	M	Interlochen, NPR	30
1012	WQRS	105.1	MI	Detroit	225	24 AL	1				
1019	WMKC	102.9	MI	St. Ignace	265	0530	WVCX	98.9	WI	Tomah, g	53
1025	WKAR	90.5	MI	E. Lansing	275	24 TF	3				
1028	WBCT	93.7	MI	Grand Rapids			WBNI	89.1	IN	Ft. Wayne, music	
1038	CIMF	94.9		Hull	210		through	the nic	ht, in	n very strong	36
1200	CBO	91.5		Ottawa	210						
	WXXI	91.5	0.00	Rochester	144						
				Quebec City	450						
	unID	100.1	I GR	k, ad for Brewers next g			(				
			MICI		anne				H		
2104				B Pt.Washington?)	070			1450	Radia I	Port Huron	
				E Lansing	270			1430	Hadlo-	A A	
				Burlington	300						
2156				Mt.Pleasant			1		9		
	CJMM			Rouyn-Noranda	270		C		in ster	eo 107	
22??											
22??	CJLA	104.9	PQ	Lachute	280						
22?? 2302	CJLA WSLU			Lachute Canton	280 250						
22?? 2302 2335		89.5	NY								

### <u> ሰውደር መሬደስ ታጠ ወአ</u> MIKE BUGAJ - 69 SHERMAN ROAD - ENFIELD, CONNECTICUT 06082

	h IF modified), Probe 9 at 30 feet with rotor. New
re underlined. EPTEMBER 30, 1995 TF 239 CFRQ 104.3 NS Halifax, "NS Home of R &F 246 CIOO 100.1 NS Halifax, "Reel Time", CBC 248 CBAF5 92.3 NS Halifax, "Reel Time", CBC 248 CBAF5 92.3 NS Halifax, "Reel Time", CBC 248 CBAF5 92.3 NS Halifax, "Reel Time", CBC 249 CBHY 92.1 NS Yarmouth, CBC news 313 CJLS 93.5 NS New Tusket, Good Time Oldies 320 CKTO 100.9 NS Truro, Good Time Oldies CCCSS SALFM	0111 CBCT 96.1 PEI Charlottetown. "Newline"

This opening was the strongest and most widespread opening to the Maritimes that I've ever seen here. While phasing out WHOM 94.9 I was left with a country station with talked a lot about the CMA awards and had generic IDs like "Your station for today's hot new country" and "Your home for the widest variety of country around". Also had a Sears siding spot. CFQM 103.9 had a show called "Country Cabaret" with more talk about the CMA awards, and I wonder if this was the same program CKPE also had. WMEB was a real surprise with WGBH phased out. The only ID was a six station ID for Maine Public Radio. CBCT 96.1 was heard with WSRS phased out. There was no ID, but Canada mentioned a bit and a program at 0115 called Newsline, or something close. This whole thing began when I was on 104.3 with my antenna west looking for Utica and hearing a CFRQ ID instead. And finally, the whole thing ended with a super strong WPVR showing at 1830, and the whole thing was gone a few hours later. Wow! By the way, the distance to Sydney is 681 mi., 482 to Moncton, and 555 to Charlottetown.

### Bill Nienajadly PO Box 2999 Clifton NJ 07015-2999 (KF2OK)

Equipment: (Analog) Onkyo TX-330 Reciever & Shack FM Antenna on rotor

September 30 1995 Super Tropo	October 1 1995 Super Tropo continued
2309 CHTZ 97.7 ON St Catherines	306 0043 W297AC 107.3 NJ Branchville 45
2328 WMJQ 102,5 NY Buffalo	281 // to WAWZ 99.1 Zarepath
	0053 WSJZ 92.9 NY Buffalo 281
October 1 1995 Super Tropo	0059 WRCY 105.3 PA Hawley 68
	0130 CBCT 96.1 PEI Charlottetown 663
0023 WPIG 95.7 NY Olean	238 EE & MONO Right over strong WSRS
0037 WGGY 101.3 PA Scranton	87 Confirmed by Mike Bugaj in CT.
(rarely heard due to WKCI off b	
0041 WNUC 107.7 NY Buffalo (finally!	ack) 0150 WHOM 94.9 NH Mt Washington 279

A big thank goes out to Mike in CT who confirmed CBCT 96.1. PEI is the last province needed to complete the Canadian Maritimes and is now my all time trop record at 663 miles. Previously my trop record was 99.7 WSHW Frankfort IN at 651 miles. This has been a outstanding season with the tropo, just unbelivable! Also thank to Joe Fela who tipped me off that Mike was getting CBCT. Goodxing! Bill

### LORTHERA JA DX DECEMBER 1995 JEFF KRUSZKA - 5024 S. BRAXTON AVE. - BATON ROUGE, LOUISIANA 70817 Equipment: Mercury Mystique Car Stereo IULY 21 ES: (in car, near Sutton, North Dakota) **TULY 1995 DX** 1129 KHPO 92.1 AR Clinton, Choctaw 20 ES: (in car, near Towner, North Dakota) and Clinton mentions 1822 WKIZ 94.9 MI Hillman, Alpena Co. Fair 21 ES: Hannaford, North Dakota 1823 WUPK 94.1 MI Marquette 1144 WLWI 92.3 AL Montgomery, country 1828 WCLX 93.9 MI Mio, "Superstation CLS" 1147 WJXA 92.9 TN Nashville it sounded like (They are // WCLS 100.7-gc) 1149 unID 94.3 KY metn. Eddyville. CBL 94.1 ON Toronto, CBC Toronto ID Highway 641, Benton, KY 1834 WMLQ 96.7 MJ Rogers City, Alepna Ment 1151 WMUF 94.1 TN Paris, appropriate calls! 1838 WLXT 96.3 MI Petoskey, BenzieCo.ment 1155 WBKR 92.5 KY Owensboro CBC (Jeff, could have 1842 unID 92.7 1156 WTWX 95.9 Al. Guntersville, weather, ID been Brandon, MB if it was CBC Stereo-gc) 1202 WKIQ 97.3 TN Parsona, church revival announcements in Bible Hill, Darden, etc. 21 ES: Rogers, North Dakota 1205 WNKX 96.7 TN Springfield, Kicks 96.7, k 1206 WXID 94.7 KY Mavfield, ment of Paducah, Carbondale, and McCracken Co. 1210 WLLX 97.5 TN Lawrenceburg MIKE CHERRY (VE7SKA) BOX 631 GANGES P.O. SALT SPRING ISLAND BRITISH COLUMBIA V8K 2W2 Home equipment: Toshiba SA 500 receiver, with 180 IF (1973 vintage) Sansui SX-1070 receiver. Magnum Sleuth 150 bandpass/pre-amp. Mobile: Toyota AM/FM Steroe w/180 IF. Antenna: Linsday FM-10 10 element yagi @ 35'. Alliance U-110 rotor. DX from Radar Hill-long Beach-west coast Vancouver OCT. 5 TR Isl. BC (Toyota FM stereo with 180 IF-modified filter) 0700-0900 tr Seattle-Tacoma, Vancouver, Bellingham, Times are PDT Salt Spring Isl FMs OCTOBER 1995 DX 0921 KCED 91.3 WA modern rock, ID, promos \$ 3 TR 0929 KHPE 107.9 OR "K-Happy" rlg. EZ list. 1934 KLCC 89.7 OR jazz \$//90.5 KLCO 0930-1120 KAST-FM Astoria OR & KISM Bellingham 2016 KSND 95.1 OR rm, \$ uses both calls & fight it out on 92.9 for dominance. "K-Sound" un-ID. 0936 KSKD 107.1 OR "K-Love"srtict un-ID. \$ rlg 4 TR talk & Christian EZ listening 0740-0900 tr Portland, Seattle-Tacoma FMs 0937 KTIL 104.1 OR K mx, wx and ads (all re-logs except where noted) 0938 KSND 95.1 OR K-Sound.calls.lite rock 0914 KITI 95.1 WA rp (AOR) \$ 0941 KCRF 96.7 OR AC oldies srtict un-ID:"Live 95" 0945-1035 Newport OR 90.5, 97.5, 102.7 0920 KLCC 89.7 OR jazz \$ upcoming events Astoria 91.9 0926 KODZ 99.1 OR "Oldies 99.1" \$ ads. 2133 K218 91.5WA Port Angeles (across the Eugene wx straits from Victoria BC. Xltr of KPLU 88.5 Tacoma 0928 KMCQ 104.5 OR ads, in briefly, weak was off-air, recently returned to air.j \$ 0930-1050 Wash coast 94.3, 103.9 104.7, Back home: Astoria OR 92.9 23 MS 0946 KGHO 95.3 WA still mono. 0642 KUER 90.1 UT 23 secs now 50s & 60s oldies local ID w/ Morn Ed. 1000 KACS 90.5 WA religious easy listening \$ 1013 KLCO 90.5 OR jazz, \$ //Eugene 89.7 1020 K207AZ 89.3WA 10w xltr of KGHP 89.9 (mono), clear signal over 120 miles of rugged mountains. 2000-2145 strong tropo from Vancouver BC. Bellingham WA (Orcas Island) & 92.1 Salt Spring Island!! (CBU-FM1 Victoria)

Power increase at KAYO 99.3 Aberdeen WA quite noticable on west coast. This is a semi-regular and only severe attenuation seems to kill the signal. only heard Vancouver's CFOX 99.3 once thru KAYO. 73's Mike

# USL CORNEL LOGOS RU

### Thomas J. Yingling, Jr. 221 Pinewood Road Baltimore, MD 21222-2345 410-282-5649

MT KENC 102.1 Bozeman , 1500 N. 30th St., zip 59101-0298. Letter from Marvin F. Granger, General Manager says my report the most distant for them ever. Send program guide, bumper sticker & etc. (Elving)

FL WTRS 102.3 Dunnellon, % 3357 SW 7 St., Ocala, FL 32674. Letter from Lee J. Freshwater, Dir of Eng. who apologies for being late in responding, along with bumper stickers & coverage-map. They also own WYGC 100.9 Gainesville & WCTQ 92.1 in Gainesville & plan to add another station he can't reveal. Said they deleted WTRA-AM 920 & WJBU 1080 Port St. Joe because daytime AM was too expensive to operate & "FM" is the "money machine". (Elving)

WY KLGT 92.7 Buffalo, 1221 Fort St. zip 82834. Letter & hat from both Smokey Wildeman, GM & Judy Wildeman, Office Mgr. (co-owners). They weren't surprised to be heard in the Duluth area, knowing that other fm stations from various parts of the U.S. were bouncing "off our tower from time to time," with a Spanish speaking station heard even in their local area through KLGT. They mentioned they'll be going to 100,000 watts on 92.9 at end of July 95'. (Elving)

MN KADU . 90.1 Hibbing, 12104 Old Hwy. 169, zip 55746. Letter from Jarel Pittman saying mine is the first "hard copy" report from a fringe area for this 100 watt

station at 65 miles. He likes my ideal of a local translator for this new stereo Christian contemporary station. (Elving)

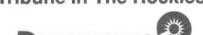
MN KSKK 94.7 Staples, % 110 S.E. Bryant Ave., Wadena, MN 56482. I got an FAX'ed reply from Ms. Gene M. Kanten, GM saying "It is very rare that people take the time to write a letter to us let us know they are enjoying the station." Fax'ed station coverage map, etc. Fax line is 218-732-3306 (Elving) {an fax'ed qsl, very different !}

MN KARL Tracy, NOTE: NO FRE-QUENCY OR ADDRESS GIVEN AT ALL Just given was telephone # as 507-532-3739. As my first FAX'ed QSL, with my report send back with the note, "Thanks you that was us, Brad Stroutman, G. M. (Elving) { Note: What good is it to report an OSL item, if you can NOT give all the details? By the way, the frequency is 105.1 mhz. & still NO addresss found in my books. TY } MS WBBN 95.9 Taylorsville, P. O. Box 6408, zip 39441. Letter from Larry Blakeney, Pres. thanking me for tuning in "Pine Belt Country B-95 all the way up in Minnesota" Also send bumper stickers, mug, a "B-95FM" Mississippi car license plate, key chain and request for information on the latest "FM Atlas". (Elving)

MT KMMS 95.1 Bozeman, 125 W. Mendenall, Str. 1, zip 59715. Letter from Mary J. Atkins, accusing me being their most distant listener ever. The letter I wrote was passed around the station for the whole staff to read, with words like "phenomenal" & "wow" used to describe their getting out so far. Also send station brochures, a cap, & a custom CD. (Elving)

MB CFQX 92.9 Selkirk, % 1700-155 Carlton St., Winnipeg zip R3C 3H8. I send them a FAX'ed report of my 1987 reception when I was in Winnipeg Nov. '84. Reply from James A. Millican, GM said my "letter comes from the greatest distance anyone has reported out signal" (Elving)







TX KMOC 89.5 Wichita Falls, P. O. Box 41, zip 76307. Letter from Lynda Stringer, PD also send bumper sticker, program guide & envelope for me to donate to this nonprofit ministry. (Elving)

VA WFOS 88.7 Chesapeake, 1617 Cedar Rd. zip 23320-7111. Letter from Dennis L. McCurdy, PD who says they are the oldest high school fm station. (Elving)







Abbreviations used in this col-

ERP= Effective Radiated Power in kW

HAAT=Height Above Avg. Terrain

nc= no change Tl= Tower Location

CP= Construction Permit

Pr= Province (of Canada)

\*= Non-commercial

CRTC=Canadian Radio-Television

Commission

DBS= Direct Broadcast Sat.

SS:= Spanish language

LPRT=Low Power Relay Transmitter

(Canada)

TBD= To Be Determined

# CONSTRUCTION PERMITS GRANTED TO NEW STATIONS

St Ch ERP HAAT City FL 45 3020 310 Miami (25°59'34"/80°10'27") (the existing WHFT-45 tower in) (the Miami tower farm) MN 201260 332 Worthington (43°53'53"/95°56'50") (2.5km S of Chandler on MN-91,) (Murray Co.) (co-owned with KWCM-10)

See The TBN Surprise below for more information on the Miami grant.

# APPLICATIONS TO CHANGE CONSTRUCTION PERMITS

<u>St Ch ERP HAAT Call City</u> AZ 46 1843 1095 KXGR Green Vall. (32°24'54"/110°42'56") (Mt. Bigelow, the Tucson UHF

tower farm. Was 4900kW/618m from a site 10 miles south & 24 miles east.)

**IA 48 2920 323 KTVC Cedar Rapids** (42°17′17″/91°52′54″) (7.2km N of Urbana on US-150, close to the previous site. Was

1510kW/321m.) MA 48\*1197 204 WYDN Worcester

(42°08'32"/72°13'28") Ino change in tower location. Was 3020kW/398m.)

34

# APPLICATIONS TO CHANGE CONSTRUCTION PERMITS (contd.)

St Ch ERP HAAT Call City TX 55 nc 570 KHIM Conroe (30°13'50"/95°07'25") (3km NW of junction of routes 2090 and 1010, 3.7km SE of Splendora. Was 302m from a site about 35 miles

west.)
TX 62 3213 408 KAKW Killeen
(31°18'52"/97°19'37")
(2.4km NE of Moody. Was
5000kW/554m from a site 25ml. north
and 50ml. east.)

# APPLICATIONS TO CHANGE EXISTING STATIONS

St Ch ERP HAAT Call City AL 17 5000 610 WDBE Tuscaloosa (33°28′48″/87°25′47″) (6.3%m ESE of junction of Crabbe and Wint Dunn Roads, about 2 miles north of the old site. Was 37201W/674m.1

GA 34 5000 440 WNGM Athens (34°07'32"/83"51'31") (WFOX-97.1 tower 5.5km SSW of Chestnut Mtn., Hall Co.. Was 1260kW/412m from a site about 5mi. south and 15mi. east.) GA 49 1650 628 WTLH Bainbridge (4km W of US-319, 4.5km W of lamonia, coordinates not given but acpears to be about 10km east of old site. Was 1620kW/246m. This tower site may be in Florida - it's very close to the state line,! GA 14 3890 nc WTLK Rome (was 4900kW) IA 28 5000 483 KFXA Cedar Rapids (42°05'25"/92°05'13") (6441 21st Ave. Drive, Big Grove Twp., Benton Co.. Was 1450kW/205m from a site about 30 miles east; new site is close to the other Cedar Rapids stations.) OH 53 nc 362 WWHO Chillicothe (39°35'20"/83°06'44") (400m north of US-22 & 800m NE of Williamsport, Pickaway Co.. Was 207m from a nearby, but different, site.) WI 5 nc 384 WFRV Green Bay

(was 341m from same site)

CHANGES GRANTED TO EXIST-ING STATIONS

StChERPHAATCallCityAB131.8ncCFRNAthabasca(actually CFRN-TV-12.Was 4kW.)

# CHANGES GRANTED TO EX-ISTING STATIONS (contd.)

### St Ch ERP HAAT Call City CT 8 175 363 WTNH New Haven

(was 166kW/369m. I suspect this reflects the installation of WTVU-59's antenna on the same tower.) CT 59 2843 314 WTVU New Haven (speaking of the above... Was 100kW/281m.)

LA 49 2500 nc WCCL New Orleans (TL move to 3201 Berman Hwy., coordinates not given. I believe the station was built with these parameters.)

# CHANGES GRANTED TO CON-STRUCTION PERMITS

### St Ch ERP HAAT Call City NE 24 nc 378 KLKE Albion

(41°56'26"/98°16'56") (16km W of Elgin, 5km S of NE-70, Antelope Co.. Was 366m from a site less than a mile away.)

## CALL LETTER CHANGES

Was WNRW-45 Now WXLV-45 Winston-Salem, NC

## NETWORK CHANGES

Station			Was	Now
WGGT-48	Grnsbo.,	NC	Fox	ABC

WGGT had been relaying WNRW (now WXLV) when both were Fox affiliates; it now continues to relay WXLV as ABC.

## NEW STATIONS ON THE AIR

### Phoenix, AZ: KASW-61z:

2510kW/541m; 33°20'01"/112°03'44" on the KTVK-3 tower on South Mountain. WB affiliate; granted operating license in late October.

### STATIONS BACK ON THE AIR

### Lebanon, TN: WJFB-66-:

2240kW/161m; 36°09'13"/86°22'46" in the vicinity of Gladeville, about 30km east of Nashville. Seen by yours truly in early November with Weather Channel, now running mostly religious programs.

# CHANGES ON THE AIR

Ch	Call	Location	VUD issue
4	WTTV	Bloomington, IN	7/95
5	KCTV	Kansas City, MO	2
48	WNTZ	Natchez, MS	?
2.6	WUNL	Wnstn-Salem, NC	?
54	WCCV	Arecibo, PR	?
11	WLII	Caquas, PR	1/94
14	KJZZ	Salt L. C., UT	7/95
21	WHA	Madison, WI	12/94
20	KFNB	Casper, WY	2

## SPECIAL REPORT – THE TBN SURPRISE

Yes, you read properly, the *TBN* surprise! A FCC administrative law judge has taken an action that could change the face of religious television.

Judge Joseph Chachkin was called upon to rule on Glendale Broadcasting's competing application for TBN's channel 45 in Miami. Chachkin ruled that National Minority Television, licensee of KNMT-24 Portland, is in fact controlled by TBN. And, he ruled National Minority was used specifically to claim minority preferences when applying for the KNMT license and several translator and LPTV licenses.

Quoting the judge, "The findings establish that TBN and (TBN president) Paul Crouch created a 'sham' corporation to take advantage of the minority preference. In light of the egrégious misconduct...the loss of its license is mandated."

TBN has a month to appeal the ruling, and their lawyers have promised to do so. Even if Judge Chachkin's ruling is upheld, it only directly affects the license of WHFT Miami.

But such findings of unfitness have in the past forced firms to sell <u>all</u> their stations. For example, after a similar ruling in 1980, RKO was forced to sell stations including WHDH-7, WOR-9, and KHJ-9.

Note that the station affected is owned by TBN, not National Minority. This means all TBN licenses are potentially at risk, as well as that of KNMT. Other competing applications have already been filed against KTBN-40, WTBY-54, WHSG-63, and KNMT. And petitions to deny license renewal (and leave the channels dark, at least temporarily) have been filed against KNMT, KTBN, and KDTX-58. The judge has already held a hearing on WHSG-63's license, but no decision has been released.

Two other groups of TBN affiliates are owned by firms with close

### (TBN Surprise, contd.)

ties to Crouch. Sonlight Broadcasting (with several stations in the South) and Community Educational TV (with two in Texas) might possibly face challenges if the WHFT challenge succeeds. A firm related to National Minority also recently bought the CP for WWRS-52 Mayville (Milwaukee), Wis..

Rulings against TBN would not, however, totally destroy the network. A number of affiliated stations are independently owned. Some of the better known independent affiliates are WTCT-27, WWTO-35, and WNYB-49; these stations' licenses would be unaffected. Some of the LPTVs carrying TBN are also independently owned.

Don't count on seeing any full-power stations disappear. don't think a full-power station has ever disappeared as the result of a license revocation or non-renewal. Instead, competing applications for new stations are granted, and the new station generally arranges to purchase the equipment from the previous licensee. Indeed, the FCC rarely revokes licenses on its own motion. They're usually lost as the result of a successful challenge by someone else who wants the channel.

LPTV might (or might not) be another story. The ruling could potentially also affect the numerous LPTVs owned by TBN and its related companies. I'm sure some of the LPTVs in larger communities would be taken over by other firms, or some other religious outfit (Three Angels?) might get involved. As with the full-power stations, some of the LPTVs are independently owned and will not be affected.

Nor would I count on TBN itself disappearing. Even if all broadcasting licenses are revoked, TBN and its affiliated groups still produce lots of programming. And there are plenty of TV stations looking for programming to air.

Again, this all becomes a moot point if TBN wins on appeal. I would expect appeals to take at least a year, if not longer.

### OTHER STUFF

36

An ad for the Hubbard's (KSTP-5, KSAX-42, KRWF-43) USSB satellite service in the October 16 issue of Broadcasting and Cable presents a rather interesting survey of America's TV habits ...

flashing 12:00..

15 of the population watches TV in the nude. (shades of the 60's?)

3 of Americans are not sure whether they own a VCR! (disturbingly... I spoke with one of this 3. while trving to resolve an interference problem in a town of 5,000 people, while working for WISC-3 in the late 1980s. Yes, the guy did own a VCR. No, he didn't know he owned a VCR!)

## FORUM

### Jeff Kruszka, Baton Rouge LA:

Jeff has moved a couple of miles, and notes an improvement in DX from the new location. He's also noted three new LPTVs:

K67GL, Bunkie LA, // WNTZ-48 Fox K52EV, Leesville, LA, // WNTZ-48 K62EM, Pasco/Kennewick, WA with test pattern

### Jeff Kitsko, Latrobe PA:

Another Jeff is among quite a few members who noticed ABC welcoming their.new affiliate in South Bend, Indiana. In late October, "ABC-58, WBND" joined the network. This is ABC's first LPTV affiliate, W58BT. Bill Draeb in Wisconsin saw them first, with a test pattern, and Bill notes their programming is simulcast on W69BT in the same city. Jeff, and other writers, have suggested the calls are actually WBND-LP, but I've seen no call change through the FCC yet.

I don't think CBS has any LPTV affiliates at this time. NBC has one in Montana.

Jeff also asks, "Any word on if this same thing might happen in Tupelo/West Point?" Not yet. It may never happen. Despite publicity that WLOV-27 had gone Fox, it has not yet happened. WLOV is definitely still an ABC affiliate; interestingly, it's LMAd by NBC affiliate WTVA-9, and many non-network programs are supered with "This program provided by WTVA, Inc."!

CBS's Cleveland affiliate WOIO-19 has added a full late newscast at llpm. The show is produced by WOIO's LMA partner WUAB-43.

### Bill Draeb, Kewaunee WI:

Bill noted "WBND" before they even joined ABC. In mid-October. he noted a continuous ID slide both on channels 58 and 69. The slide 17\* of all VCR clocks are still included the "fake calls" WBND, the ABC logo, a large 58, both sets of LPTV calls, and the text "Hello South Bend. Give us a call at (219)

### (Forum, Bill Draeb, contd.)

287-WBND". Bill called that number but got no answer.

just a bit stronger than 58. (W58BT) 69's ERP is considerably higher, but 58 is on one of the full-power stations' towers south of town, and is probably at a much higher elevation.

### John Ebeling, Bloomington MN:

John forwarded an item from the September 29 Duluth News-Tribune regarding the elusive KNLD-21. It starts rather ominously: "Way back in the fall of 1993, word first leaked out that a new station would soon hit the airwaves. 'Soon' has turned into a very long time. Nearly two years have gone by .... "

Since April 1995, KNLD-TV has been on the air a scant 3 hours daily. And, the occasional Big 10 football game. (get a load of Northwestern!) Original plans were for KNLD to operate under a LMA contract with KBJR-6. But negotiations towards that contract have broken off. At this time, KNLD has an entire one employee, an engineer.

It probably seems incredible to most of us, but there are still cities with no UHF stations! Not to long ago, I wrote about Boise, Idaho's first UHF station, religious outfit K22DX. KNLD will be Duluth's first UHF, resulting in some interesting writing in the paper:

"But KNLD won't act exactly like the other TV stations in the market. UHF stations like KNLD operate on the ultra high freugncy band on the broadcast spectrum. Most viewers will need a special loop antenna to pull in the signal.

Because the strength of KNLD's broadcast signal will be limited compared to those of VHF stations like local channels 3, 6, 8 and 11, being carried on cable will be important." (channel 11? I think that's a

typo meant to refer to WDIO-10..)

John has yet to receive even a sync bar from KNLD at his Alborn cabin. Checking further into my database, I find the station listed for 44.7kW at 180m HAAT, considerably lower than the printed DB and consistent with the weak signal at John's location.

### Bruce Elving, Esko MN:

Bruce forwarded the same News-Tribune article John did. He says KNLD seems to now (as of late September) be totally off the air - "They used to run three hours an afternoon, Monday through Friday."

### Pat Dyer, San Antonio TX:

Here's a new one... Begin-He says channel 69 (W69BT) is ning in early November, Pat was seeing a station with color bars and a supered "TransGuide(tm) LPTV Test, Channel 54". A few weeks later, programming appeared on channel 54 - traffic shots, from several cameras around the city, shooting San Antonic's major freeways.

The same video is appearing on San Antonio's "regular" TV stations, as part of their newscasts. Pat says he thinks it's a joint venture of the Texas and U.S. Departments of Transportation.

I've seen similar traffic shots on the WTMJ-4 and WITI-6 newscasts in Milwaukee, and they certainly appeared to have come from some government agency. It was obvious the same shots were appearing on both stations. Here in Nashville, WSMV-4 and WTVF-5 operate traffic cameras, but they're owned by the individual stations. In Nashville, the camera signals are linked back to the stations by optical fiber (WTVF) or 13GHz microwave. (WSMV) I don't know how they're linked in Milwaukee, but don't remember seeing anvthing unusual on LPTV.

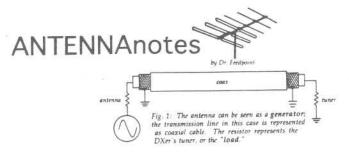
I can find nothing in the FCC records of any LPTV on 54 in Bexar County. But this might just go to enforce the idea that the federal government has something to do with this facility. U.S. government stations are not regulated by the FCC. It's guite possible the government chose channel 54, and didn't bother to tell the FCC about their decision.

Something seems to be happening with the channel 2 CP in Fredericksburg. Unfortunately, it took a tradedy to bring out the information. Former KONO-12 (now KSAT-12) executive, and long-time South Texas broadcaster Bob Roth was killed in an automobile accident in the Hill Country between San Antonio and Fredericksburg in October. Roth's car was struck broadside by a 24' truck, killing him and injuring his two passengers.

Local media reports said Roth's passengers were from Hearst Broadcasting, and they were visiting potential transmitting sites for channel 2.

DX ETC.

There'd be something here if Bill Gates would let me save my work ... 13 5.44



### CONTINUED FROM THE NOVEMBER VUD, P.42...

Speaking of the worst transmission line you can buy...beware! "Crap cable" is out there, and not just in Radio Shack clearance bins. "Ya gets what ya pays for" all too often when it comes to buying T-line as a consumer item. That's only just a part of why I tend to discourage some of you from doing it yourself when putting together a good (as in low-loss) DX antenna system. Your local antenna professional will tend to use the "good stuff" if he's reputable....the "good stuff" tending to be the brands such as Belden and General Instrument. RG-59U will be found in discount outlets everywhereheck, even some drugstores carry pre-cut lengths (50 or 100 feet runs, most often) with poorly preinstalled male F-connectors. Take the Doctor's advice...avoid 'em!

Now it is true that, theoretically, simple 300-ohm twin lead has lower loss than simple RG-59U, when lengths are equal. Ordinary 300-ohm 22 gauge copper twinlead would show up as just less than 5.0 dB of loss per 100 feet at 500 MHz, while theory would have RG-59 using a 22 gauge copper center connector at about 5.5 dB loss at the same frequency. But in reality, once both runs were installed, you could easily see an additional 6 to 8 dB of loss on the 300-ohm line just because of the route it took on the way from antenna to tuner, passing metal gutterwork, other cables, and so forth. But the additional real-world loss on the same run of even the cheapest RG-59 would not be much more than 2.0 dB or so. That is the kind of difference that makes a difference, so to speak!

If you are a UHF-TV DX enthusiast, low-loss coax cable is a must. If the run from your DX antenna to UHF TV signal tuner is reasonably managable, say up to 75 or 100 feet or so, RG-11U will be your best choice, with RG-6U a workable alternative, assuming you have a decent UHF mast-mounted pre-amp at the feed of your UHF antenna. But anything beyond that requires a special strategy, meaning you may want to consider 75-ohm "hardline." (Either ".412" or ".750"-visit your local cable-TV head end if you need to familiarize yourself with this kind of high-performance T-line) DXers have been known to find great bargains on oddball lengths of this line at electronics flea marts and regional "hamfests." It's somewhat plentiful--after all, this IS the stuff used as "trunkline" by cable-TV operators everywhere, at least until fibre-optic systems start to really take over by '95 or so. This is for the *strious* DXer, especially the type that uses a tower. Hardline is very expensive-the special connector/adaptors to convert to standard "F" fittings can be real budget killers--but is the route one must take to be "loaded for bear" in the UHF TV DX hobby.

For most DXers purposes then, coaxial cable will always be the better DX system choice, assuming it is of good quality and has been properly installed. A chief virtue of coaxial cables such as RG-6U and RG-11U not generally found in 300-ohm line is very low-to-almost nil local signal pickup attributable to the shlelding found in this type of T-line. That is important in preserving the signal nulls (in otherwords, the shape of the antenna's directivity pattern) found in a good directive antenna when using it for DXing.

Here's hoping you will make the smart choice when putting together your DX system. Always use good quality low-loss coaxial cable; don't skimp here--the T-line is key to much of your DX success!

COMING SOON IN THE V.U.D.:

LOTS MORE ON ANTENNAS...STEVE SPRACHMAN TAKES A VIEW FROM ABOVE...1995'S AMAZING E-SKIP RESULTS...CAN '96 POSSIBLY BE AS GOOD?...CONVENTION VOTE 38 RESULTS...WINTER DX REPORTS, AND MORE!

# JOIN THE CLUBHOUSE!

Beep, beep, beep - back the truck up. You're already a member of the club. So its time you let other prospective members know about the fun you're having. So check out the cool club stuff below, advertise the club, and who knows? The Board of Directors may think you're such a promoter you'll work your way to

# **CHARTER MEMBERSHIP!!??**

